RESOLUTION NO. SCV-178

JOINT RESOLUTION OF THE BOARD OF SUPERVISORS, AS THE GOVERNING BODY OF THE COUNTY OF LOS ANGELES, THE CONSOLIDATED FIRE PROTECTION DISTRICT OF LOS ANGELES COUNTY, AND THE LOS ANGELES COUNTY FLOOD CONTROL DISTRICT, AND THE BOARD OF DIRECTORS OF THE SANTA CLARITA VALLEY WATER AGENCY, THE GREATER LOS ANGELES COUNTY VECTOR CONTROL DISTRICT, AND THE SANTA CLARITA VALLEY SANITATION DISTRICT OF LOS ANGELES COUNTY, APPROVING AND ACCEPTING THE NEGOTIATED EXCHANGE OF PROPERTY TAX REVENUE RESULTING FROM ANNEXATION NO. 2019-08 (DETACHMENT OF TERRITORY FROM COUNTY OF LOS ANGELES, ANNEXATION OF SAID TERRITORY TO THE SANTA CLARITA VALLEY WATER AGENCY)

WHEREAS, pursuant to Section 99 of the Revenue and Taxation Code, for specified jurisdictional changes, the governing bodies of affected agencies shall negotiate and determine the amount of property tax revenue to be exchanged between the affected agencies; and

WHEREAS, the Board of Supervisors of the County of Los Angeles, as the governing body of the County, the Consolidated Fire Protection District of Los Angeles County, and the Los Angeles County Flood Control District, and on behalf of the County Public Library, Road District No. 5 and County Lighting Maintenance District No. 1687; and the governing bodies of the Santa Clarita Valley Water Agency, Greater Los Angeles County Vector Control District, and the Santa Clarita Valley Sanitation District of Los Angeles County, have determined the amount of property tax revenue to be exchanged between their respective agencies as a result of the Santa Clarita Valley Water Agency Annexation No. 2019-08 is as set forth below:

NOW, THEREFORE, BE IT RESOLVED as follows:

- 1. The negotiated exchange of property tax revenue between the County of Los Angeles, Consolidated Fire Protection District, Flood Control District, County Public Library, Road District No. 5, County Lighting Maintenance District No. 1687, the Santa Clarita Valley Water Agency, the Greater Los Angeles County Vector Control District, and the Santa Clarita Valley Sanitation District of Los Angeles County, as a result of the Santa Clarita Valley Water Agency Annexation No. 2019-08 ("Annexation No. 2019-08") which proposes the detachment of territory from the County and annexation of said territory to the Santa Clarita Valley Water Agency, is approved and accepted.
- 2. In the fiscal year commencing in the year after the filing of the statement of boundary change for Annexation No. 2019-08 with the Board of Equalization pursuant to Government Code sections 54902 and 57204, and every fiscal year thereafter, the following ratios of the annual property tax growth in Tax Rate Areas shall be transferred to the Santa Clarita Valley Water Agency as a result of Annexation No. 2019-08 to the District. The other affected taxing entities' shares of property tax growth in Tax Rate Areas shall be adjusted as calculated by the Auditor-Controller of Los Angeles County.

Joint Resolution Santa Clarita Valley Water Agency Annexation No. 2019-08 Page 2 of 6

Tax Rate Area	Annual Tax Increment Ratio Transfer to the District	Tax Rate Area	Annual Tax Increment Ratio Transfer to the District	Tax Rate Area	Annual Tax Increment Ratio Transfer to the District
6635	0.029492219	13979	0.029492219	14282	0.029492219
11371	0.029357124	14076	0.029357124	14617	0.029357124
13645	0.029357124	14128	0.029492219	15546	0.029357124
13647	0.029492219	14148	0.029357124	15552	0.029357124
13975	0.029357124	14280	0.029357124	16322	0.029357124

- 3. There shall be no additional transfer of property taxes as a result of Annexation No. 2019-08.
- 4. If at any time after the effective date of this resolution, the calculations used herein to determine initial property tax transfers or the data used to perform those calculations are found to be incorrect thus producing an improper or inaccurate property tax transfer, the property tax transfer shall be recalculated and the corrected transfer shall be implemented for the next fiscal year.

SIGNATURES ON FOLLOWING PAGE REMAINDER OF PAGE LEFT INTENTIONALLY BLANK

Joint Resolution Santa Clarita Valley Water Agency Annexation No. 2019-08 Page 3 of 6 PASSED, APPROVED AND ADOPTED this 6th day of Ocotber by the following vote: AYES: Director Atkins, E. Colley, K.Colley, ABSENT: None Cooper, DiPrimio, Ford, Gladbach, Gutzeit, Kelly, Martin, Mortensen and Plambeck NOES: None ABSTAIN: None Santa Clarita Valley Water Agency Jay Rmain Gary Martin, President Print Name and Title ATTEST: pullarcobs 1

(Signed in Counterpart)



County of Los Angeles **CHIEF EXECUTIVE OFFICE**

Kenneth Hahn Hall of Administration 500 West Temple Street, Room 713, Los Angeles, California 90012 (213) 974-1101 http://ceo.lacounty.gov

September 2, 2020

Board of Supervisors HILDA L. SOLIS First District

MARK RIDLEY-THOMAS Second District

SHEILA KUEHL Third District

JANICE HAHN Fourth District

KATHRYN BARGER Fifth District

April Jacobs Santa Clarita Valley Water Agency 27234 Bouquet Canyon Road Santa Clarita, CA 91350

Dear Ms. Jacobs:

JOINT TAX TRANSFER RESOLUTION SANTA CLARITA VALLEY WATER AGENCY ANNEXATION NO. 2019-08

Enclosed is a complete copy of the Joint Tax Transfer Resolution (Resolution) to be adopted by your agency, including five (5) pages for original signatures.

The original signature pages are required to ensure that each affected agency receives a fully executed Resolution with original signatures. Please assist our Office in facilitating the processing of the enclosed Resolution by executing and returning all of the original signature pages to:

> County of Los Angeles, Chief Executive Office Economic Development and Affordable Housing Division 500 West Temple Street, Room 750 Los Angeles, CA 90012 Attention: Doyle Chow

Additionally, please email the original signature pages at your earliest convenience to dchow@ceo.lacounty.gov. If you have any questions, please feel free to contact Doyle Chow at (213) 893-0055.

Sincerely.

ALLISON E. CLARK

Senior Manager

Economic Development and Affordable Housing Division

AC:JO DC:yy

Enclosures

H:/Joint Tax Transfer Resolution -- City of Rancho Palos Verdes No. 2019-08_SCWVA_09-02-20

[This page intentionally left blank.]

and the second of the second o

in personal control of the second control of

and the second of the second

en in estélica de la marchia. California este al describió de la

RESOLUTION NO.

JOINT RESOLUTION OF THE BOARD OF SUPERVISORS, AS THE GOVERNING BODY OF THE COUNTY OF LOS ANGELES, THE CONSOLIDATED FIRE PROTECTION DISTRICT OF LOS ANGELES COUNTY, AND THE LOS ANGELES COUNTY FLOOD CONTROL DISTRICT, AND THE BOARD OF DIRECTORS OF THE SANTA CLARITA VALLEY WATER AGENCY, THE GREATER LOS ANGELES COUNTY VECTOR CONTROL DISTRICT, AND THE SANTA CLARITA VALLEY SANITATION DISTRICT OF LOS ANGELES COUNTY, APPROVING AND ACCEPTING THE NEGOTIATED EXCHANGE OF PROPERTY TAX REVENUE RESULTING FROM ANNEXATION NO. 2019-08 (DETACHMENT OF TERRITORY FROM COUNTY OF LOS ANGELES, ANNEXATION OF SAID TERRITORY TO THE SANTA CLARITA VALLEY WATER AGENCY)

WHEREAS, pursuant to Section 99 of the Revenue and Taxation Code, for specified jurisdictional changes, the governing bodies of affected agencies shall negotiate and determine the amount of property tax revenue to be exchanged between the affected agencies; and

WHEREAS, the Board of Supervisors of the County of Los Angeles, as the governing body of the County, the Consolidated Fire Protection District of Los Angeles County, and the Los Angeles County Flood Control District, and on behalf of the County Public Library, Road District No. 5 and County Lighting Maintenance District No. 1687; and the governing bodies of the Santa Clarita Valley Water Agency, Greater Los Angeles County Vector Control District, and the Santa Clarita Valley Sanitation District of Los Angeles County, have determined the amount of property tax revenue to be exchanged between their respective agencies as a result of the Santa Clarita Valley Water Agency Annexation No. 2019-08 is as set forth below:

NOW, THEREFORE, BE IT RESOLVED as follows:

- 1. The negotiated exchange of property tax revenue between the County of Los Angeles, Consolidated Fire Protection District, Flood Control District, County Public Library, Road District No. 5, County Lighting Maintenance District No. 1687, the Santa Clarita Valley Water Agency, the Greater Los Angeles County Vector Control District, and the Santa Clarita Valley Sanitation District of Los Angeles County, as a result of the Santa Clarita Valley Water Agency Annexation No. 2019-08 ("Annexation No. 2019-08") which proposes the detachment of territory from the County and annexation of said territory to the Santa Clarita Valley Water Agency, is approved and accepted.
- 2. In the fiscal year commencing in the year after the filing of the statement of boundary change for Annexation No. 2019-08 with the Board of Equalization pursuant to Government Code sections 54902 and 57204, and every fiscal year thereafter, the following ratios of the annual property tax growth in Tax Rate Areas shall be transferred to the Santa Clarita Valley Water Agency as a result of Annexation No. 2019-08 to the District. The other affected taxing entities' shares of property tax growth in Tax Rate Areas shall be adjusted as calculated by the Auditor-Controller of Los Angeles County.

Tax Rate Area	Annual Tax Increment Ratio Transfer to the District	Tax Rate Area	Annual Tax Increment Ratio Transfer to the District	Tax Rate Area	Annual Tax Increment Ratio Transfer to the District
6635	0.029492219	13979	0.029492219	14282	0.029492219
11371	0.029357124	14076	0.029357124	14617	0.029357124
13645	0.029357124	14128	0.029492219	15546	0.029357124
13647	0.029492219	14148	0.029357124	15552	0.029357124
13975	0.029357124	14280	0.029357124	16322	0.029357124

- 3. There shall be no additional transfer of property taxes as a result of Annexation No. 2019-08.
- 4. If at any time after the effective date of this resolution, the calculations used herein to determine initial property tax transfers or the data used to perform those calculations are found to be incorrect thus producing an improper or inaccurate property tax transfer, the property tax transfer shall be recalculated and the corrected transfer shall be implemented for the next fiscal year.

SIGNATURES ON FOLLOWING PAGE REMAINDER OF PAGE LEFT INTENTIONALLY BLANK

Joint Reso Santa Clar Page 3 of 6	ita Valley Water Agency Anne	xation No. 2	2019-08
PASSED, 20	APPROVED AND ADOPTE by the following vote:	ED this	day of,
AYES:	ABSENT:		
NOES:	ABSTAIN:		
			Santa Clarita Valley Water Agency
			Signature
			Print Name and Title
ATTEST:			
Secretary	(Sig	-	nterpart)

[This page intentionally left blank.]

Annexation To: Account No.

TRA:

Annexation Number:

Santa Clarita Valley Water - CLWA

Santa Clarita Valley Water - CLWA

302.01 06635 2019-08

	their 2019-20 Tax Sharing Ratios	(1) Current Tax Share - AF49	(2) = (1) / Total	(3) Proposed Dist Share	(4) = (2) * (3) Alloc of Dist Share	(5) Allocation Adjustments	(6) = (1) + (5) New Net Share
Accnt No.	Taxing Agency	Snare - AF49		DISC Share			
001.05	LOS ANGELES COUNTY GENERAL	0.234573050	23.4573%	0.058113132	0.013631783	-0.013952827	0.220620223
001.20	L.A. COUNTY ACCUM CAP OUTLAY	0.000135651	0.0136%	0.058113132	0.000007883	0.000000000	0.00013565
003.01	L A COUNTY LIBRARY	0.028410091	2.8410%	0.058113132	0.001650999	-0.001650999	0.026759092
005.25	ROAD DIST # 5	0.007383292	0.7383%	0.058113132	0.000429066	-0.000429066	0.00695422

Acent No.	Taxing Agency	Share - AF49	Percent	Dist Share	Dist Share	Adjustments	Net Share
001.05	LOS ANGELES COUNTY GENERAL	0.234573050	23.4573%	0.058113132	0.013631783	-0.013952827	0.220620223
001.20	L.A. COUNTY ACCUM CAP OUTLAY	0.000135651	0.0136%	0.058113132	0.000007883	0.000000000	0.000135651
003.01	L A COUNTY LIBRARY	0.028410091	2.8410%	0.058113132	0.001650999	-0.001650999	0.026759092
005.25	ROAD DIST # 5	0.007383292	0.7383%	0.058113132	0.000429066	-0.000429066	0.006954226
007.30	CONSOL. FIRE PRO.DIST.OF L.A.CO.	0.185810671	18.5811%	0.058113132	0.010798040	-0.010798040	0.175012631
007.31	L A C FIRE-FFW	0.005388823	0.5389%	0.058113132	0.000313161	0.000000000	0.005388823
030.10	L.A.CO.FL.CON.DR.IMP.DIST.MAINT.	0.002210759	0.2211%	0.058113132	0.000128474	-0.000128474	0.002082285
030.70	LA CO FLOOD CONTROL MAINT	0.012461241	1.2461%	0.058113132	0.000724161	-0.000724161	0.011737080
061.80	GREATER L A CO VECTOR CONTROL	0.000322714	0.0323%	0.058113132	0.000018753	-0.000018753	0.000303961
067.35	STA CLRTA VLY SANIT DIS OF LA CO	0.030800260	3.0800%	0.058113132	0.001789899	-0.001789899	0.029010361
400.00	EDUCATIONAL REV AUGMENTATION FD	0.059887469	5.9887%	0.058113132	0.003480248	Exempt	0.059887469
400.01	EDUCATIONAL AUG FD IMPOUND	0.131877650	13.1878%	0.058113132	0.007663823	Exempt	0.131877650
400.15	COUNTY SCHOOL SERVICES	0.001666570	0.1667%	0.058113132	0.000096849	Exempt	0.001666570
400.21	CHILDREN'S INSTIL TUITION FUND	0.003294382	0.3294%	0.058113132	0.000191446	Exempt	0.003294382
581.01	NEWHALL SCHOOL DISTRICT	0.097009864	9.7010%	0.058113132	0.005637547	Exempt	0.097009864
581.06	CO.SCH.SERV.FD NEWHALL	0.009301785	0.9302%	0.058113132	0.000540555	Exempt	0.009301785
581.07	DEV.CTR. HDCPD.MINOR-NEWHALL	0.001027072	0.1027%	0.058113132	0.000059686	Exempt	0.001027072
757.02	HART WILLIAM S UNION HIGH	0.094703796	9.4704%	0.058113132	0.005503534	Exempt	0.094703796
757.06	CO.SCH.SERV.FD HART, WILLIAM S.	0.000387574	0.0388%	0.058113132	0.000022523	Exempt	0.000387574
757.07	HART, WILLIAM SELEM SCHOOL FUND	0.049842063	4.9842%	0.058113132	0.002896478	Exempt	0.049842063
814.04	SANTA CLARITA COMMUNITY COLLEGE	0.043505223	4.3505%	0.058113132	0.002528224	Exempt	0.043505223
302.01	Santa Clarita Valley Water - CLWA	0.000000000	0.0000%	0.058113132	0.000000000	0.000000000	0.029492219
	Total	1.00000000	100.0000%		0.058113132	-0.029492219	1.000000000

⁽¹⁾ Current share as reflected in the Auditor's ATI distribution in AF 49. Must total 1.000000000.

⁽²⁾ Must total 100%.

⁽³⁾ Weighted average water district share as verified by Auditor.

⁽⁴⁾ Must total share reflected in Column (3).

⁽⁵⁾ Reflects exemption for school entities and County general fund obligation for debt service and FFW.

⁽⁶⁾ Final share distributions to be reflected in tax transfer resolution.

Account No.

TRA:

Annexation Number:

Santa Clarita Valley Water - CI WA

Santa Clarita Valley Water - CLWA

302.01

11371 2019-08

Santa Ciarita Valley Water - CLVVA	0.0561
Based on their 2019-20 Tax Sharing Ratios	

Dasca On	Then 2010-20 Tax onating Natios	(1)	(2) = (1) / Total	(3)	(4) = (2) * (3)	(5)	(6) = (1) + (5) New
Acent No	. Taxing Agency	Current Tax Share - AF49	Percent	Proposed Dist Share	Alloc of Dist Share	Allocation Adjustments	Net Share
001.05	LOS ANGELES COUNTY GENERAL	0.250335238	25.0335%	0.058113132	0.014547774	-0.014890064	0.235445174
001.20	L.A. COUNTY ACCUM CAP OUTLAY	0.000139622	0.0140%	0.058113132	0.000008113	0.000000000	0.000139622
003.01	L A COUNTY LIBRARY	0.028900824	2.8901%	0.058113132	0.001679517	-0.001679517	0.027221307
005.25	ROAD DIST # 5	0.007555484	0.7555%	0.058113132	0.000439072	-0.000439072	0.007116412
007.30	CONSOL. FIRE PRO.DIST.OF L.A.CO.	0.185810671	18.5811%	0.058113132	0.010798040	-0.010798040	0.175012631
007.31	LACFIRE-FFW	0.005750460	0.5750%	0.058113132	0.000334177	0.000000000	0.005750460
030.10	L.A.CO.FL.CON.DR.IMP.DIST.MAINT.	0.002334873	0.2335%	0.058113132	0.000135686	-0.000135686	0.002199187
030.70	LA CO FLOOD CONTROL MAINT	0.013019986	1.3020%	0.058113132	0.000756632	-0.000756632	0.012263354
061.80	GREATER L A CO VECTOR CONTROL	0.000322714	0.0323%	0.058113132	0.000018753	-0.000018753	0.000303961
067.35	STA CLRTA VLY SANIT DIS OF LA CO	0.011002000	1.1002%	0.058113132	0.000639360	-0.000639360	0.010362640
400.00	EDUCATIONAL REV AUGMENTATION FD	0.049275408	4.9275%	0.058113132	0.002863548	Exempt	0.049275408
400.01	EDUCATIONAL AUG FD IMPOUND	0.131877650	13.1878%	0.058113132	0.007663823	Exempt	0.131877650
400.15	COUNTY SCHOOL SERVICES	0.001730459	0.1730%	0.058113132	0.000100562	Exempt	0.001730459
400.21	CHILDREN'S INSTIL TUITION FUND	0.003434497	0.3434%	0.058113132	0.000199589	Exempt	0.003434497
581.01	NEWHALL SCHOOL DISTRICT	0.101185867	10.1186%	0.058113132	0.005880227	Exempt	0.101185867
581.06	CO.SCH.SERV.FD NEWHALL	0.009702254	0.9702%	0.058113132	0.000563828	Exempt	0.009702254
581.07	DEV.CTR. HDCPD.MINOR-NEWHALL	0.001068004	0.1068%	0.058113132	0.000062065	Exempt	0.001068004
757.02	HART WILLIAM S UNION HIGH	0.098790591	9.8791%	0.058113132	0.005741030	Exempt	0.098790591
757.06	CO.SCH.SERV.FD HART,WILLIAM S.	0.000411779	0.0412%	0.058113132	0.000023929	Exempt	0.000411779
757.07	HART, WILLIAM SELEM SCHOOL FUND	0.051980565	5.1981%	0.058113132	0.003020753	Exempt	0.051980565
814.04	SANTA CLARITA COMMUNITY COLLEGE	0.045371054	4.5371%	0.058113132	0.002636654	Exempt	0.045371054
302.01	Santa Clarita Valley Water - CLWA	0.000000000	0.0000%	0.058113132	0.000000000	0.000000000	0.029357124
	Total	1.000000000	100.0000%		0.058113132	-0.029357124	1.000000000

⁽¹⁾ Current share as reflected in the Auditor's ATI distribution in AF 49. Must total 1.000000000.

⁽²⁾ Must total 100%.

⁽³⁾ Weighted average water district share as verified by Auditor.

⁽⁴⁾ Must total share reflected in Column (3).

⁽⁵⁾ Reflects exemption for school entities and County general fund obligation for debt service and FFW.

⁽⁶⁾ Final share distributions to be reflected in tax transfer resolution.

Annexation To: Account No.

TRA:

Annexation Number:

Santa Clarita Valley Water - CLWA

Based on their 2019-20 Tax Sharing Ratios

Santa Clarita Valley Water - CLWA

302.01 13645

13645 2019-08

Acent No	. Taxing Agency	(1) Current Tax Share - AF49	(2) = (1) / Total Percent	(3) Proposed Dist Share	(4) = (2) * (3) Alloc of Dist Share	(5) Allocation Adjustments	(6) = (1) + (5) New Net Share
ACCIII NO							
001.05	LOS ANGELES COUNTY GENERAL	0.244741531	24.4742%	0.058113132	0.014222706	-0.014564996	0.230176535
001.20	L.A. COUNTY ACCUM CAP OUTLAY	0.000139622	0.0140%	0.058113132	0.000008113	0.000000000	0.000139622
003.01	L A COUNTY LIBRARY	0.028269886	2.8270%	0.058113132	0.001642851	-0.001642851	0.026627035
005.25	ROAD DIST # 5	0.007390539	0.7391%	0.058113132	0.000429487	-0.000429487	0.006961052
007.30	CONSOL. FIRE PRO.DIST.OF L.A.CO.	0.181754207	18.1754%	0.058113132	0.010562306	-0.010562306	0.171191901
007.31	L A C FIRE-FFW	0.005750460	0.5750%	0.058113132	0.000334177	0.000000000	0.005750460
019.40	CO LIGHTING MAINT DIST NO 1687	0.011028499	1.1028%	0.058113132	0.000640900	-0.000640900	0.010387599
030.10	L.A.CO.FL.CON.DR.IMP.DIST.MAINT.	0.002283900	0.2284%	0.058113132	0.000132724	-0.000132724	0.002151176
030.70	LA CO FLOOD CONTROL MAINT	0.012735745	1.2736%	0.058113132	0.000740114	-0.000740114	0.011995631
061.80	GREATER L A CO VECTOR CONTROL	0.000315669	0.0316%	0.058113132	0.000018344	-0.000018344	0.000297325
067.35	STA CLRTA VLY SANIT DIS OF LA CO	0.010761814	1.0762%	0.058113132	0.000625402	-0.000625402	0.010136412
400.00	EDUCATIONAL REV AUGMENTATION FD	0.049275408	4.9275%	0.058113132	0.002863548	Exempt	0.049275408
400.01	EDUCATIONAL AUG FD IMPOUND	0.131877650	13.1878%	0.058113132	0.007663823	Exempt	0.131877650
400.15	COUNTY SCHOOL SERVICES	0.001730459	0.1730%	0.058113132	0.000100562	Exempt	0.001730459
400.21	CHILDREN'S INSTIL TUITION FUND	0.003434497	0.3434%	0.058113132	0.000199589	Exempt	0.003434497
581.01	NEWHALL SCHOOL DISTRICT	0.101185867	10.1186%	0.058113132	0.005880227	Exempt	0.101185867
581.06	CO.SCH.SERV.FD NEWHALL	0.009702254	0.9702%	0.058113132	0.000563828	Exempt	0.009702254
581.07	DEV.CTR. HDCPD.MINOR-NEWHALL	0.001068004	0.1068%	0.058113132	0.000062065	Exempt	0.001068004
757.02	HART WILLIAM S UNION HIGH	0.098790591	9.8791%	0.058113132	0.005741030	Exempt	0.098790591
757.06	CO.SCH.SERV.FD HART, WILLIAM S.	0.000411779	0.0412%	0.058113132	0.000023929	Exempt	0.000411779
757.07	HART, WILLIAM SELEM SCHOOL FUND	0.051980565	5.1981%	0.058113132	0.003020753	Exempt	0.051980565
814.04	SANTA CLARITA COMMUNITY COLLEGE	0.045371054	4.5371%	0.058113132	0.002636654	Exempt	0.045371054
302.01	Santa Clarita Valley Water - CLWA	0.000000000	0.0000%	0.058113132	0.000000000	0.000000000	0.029357124
	Total	1.000000000	100.0000%		0.058113132	-0.029357124	1.000000000

⁽¹⁾ Current share as reflected in the Auditor's ATI distribution in AF 49. Must total 1.000000000.

⁽²⁾ Must total 100%.

⁽³⁾ Weighted average water district share as verified by Auditor.

⁽⁴⁾ Must total share reflected in Column (3).

⁽⁵⁾ Reflects exemption for school entities and County general fund obligation for debt service and FFW.

⁽⁶⁾ Final share distributions to be reflected in tax transfer resolution.

Account No.

TRA:

Annexation Number:

Santa Clarita Valley Water - CLWA

Based on their 2019-20 Tax Sharing Ratios

Santa Clarita Valley Water - CLWA

302.01

13647 2019-08

Acent No.	Taxing Agency	(1) Current Tax Share - AF49	(2) = (1) / Total Percent	(3) Proposed Dist Share	(4) = (2) * (3) Alloc of Dist Share	(5) Allocation Adjustments	(6) = (1) + (5) New Net Share
001.05	LOS ANGELES COUNTY GENERAL	0.229331431	22.9331%	0.058113132	0.013327176	-0.013648220	0.215683211
001.20	L.A. COUNTY ACCUM CAP OUTLAY	0.000135651	0.0136%	0.058113132	0.000007883	0.000000000	0.000135651
003.01	L A COUNTY LIBRARY	0.027789866	2.7790%	0.058113132	0.001614956	-0.001614956	0.026174910
005.25	ROAD DIST # 5	0.007222107	0.7222%	0.058113132	0.000419699	-0.000419699	0.006802408
007.30	CONSOL. FIRE PRO.DIST.OF L.A.CO.	0.181754207	18.1754%	0.058113132	0.010562306	-0.010562306	0.171191901
007.31	L A C FIRE-FFW	0.005388823	0.5389%	0.058113132	0.000313161	0.000000000	0.005388823
019.40	CO LIGHTING MAINT DIST NO 1687	0.011079249	1.1079%	0.058113132	0.000643849	-0.000643849	0.010435400
030.10	L.A.CO.FL.CON.DR.IMP.DIST.MAINT.	0.002162496	0.2162%	0.058113132	0.000125669	-0.000125669	0.002036827
030.70	LA CO FLOOD CONTROL MAINT	0.012189198	1.2189%	0.058113132	0.000708352	-0.000708352	0.011480846
061.80	GREATER L A CO VECTOR CONTROL	0.000315669	0.0316%	0.058113132	0.000018344	-0.000018344	0.000297325
067.35	STA CLRTA VLY SANIT DIS OF LA CO	0.030127855	3.0128%	0.058113132	0.001750824	-0.001750824	0.028377031
400.00	EDUCATIONAL REV AUGMENTATION FD	0.059887469	5.9887%	0.058113132	0.003480248	Exempt	0.059887469
400.01	EDUCATIONAL AUG FD IMPOUND	0.131877650	13.1878%	0.058113132	0.007663823	Exempt	0.131877650
400.15	COUNTY SCHOOL SERVICES	0.001666570	0.1667%	0.058113132	0.000096849	Exempt	0.001666570
400.21	CHILDREN'S INSTIL TUITION FUND	0.003294382	0.3294%	0.058113132	0.000191446	Exempt	0.003294382
581.01	NEWHALL SCHOOL DISTRICT	0.097009864	9.7010%	0.058113132	0.005637547	Exempt	0.097009864
581.06	CO.SCH.SERV.FD NEWHALL	0.009301785	0.9302%	0.058113132	0.000540555	Exempt	0.009301785
581.07	DEV.CTR. HDCPD.MINOR-NEWHALL	0.001027072	0.1027%	0.058113132	0.000059686	Exempt	0.001027072
757.02	HART WILLIAM S UNION HIGH	0.094703796	9.4704%	0.058113132	0.005503534	Exempt	0.094703796
757.06	CO.SCH.SERV.FD HART,WILLIAM S.	0.000387574	0.0388%	0.058113132	0.000022523	Exempt	0.000387574
757.07	HART, WILLIAM SELEM SCHOOL FUND	0.049842063	4.9842%	0.058113132	0.002896478	Exempt	0.049842063
814.04	SANTA CLARITA COMMUNITY COLLEGE	0.043505223	4.3505%	0.058113132	0.002528224	Exempt	0.043505223
302.01	Santa Clarita Valley Water - CLWA	0.000000000	0.0000%	0.058113132	0.000000000	0.000000000	0.029492219
	Total	1.000000000	100.0000%		0.058113132	-0.029492219	1.000000000

⁽¹⁾ Current share as reflected in the Auditor's ATI distribution in AF 49. Must total 1.000000000.

⁽²⁾ Must total 100%.

⁽³⁾ Weighted average water district share as verified by Auditor.

⁽⁴⁾ Must total share reflected in Column (3).

⁽⁵⁾ Reflects exemption for school entities and County general fund obligation for debt service and FFW.

⁽⁶⁾ Final share distributions to be reflected in tax transfer resolution.

Annexation To: Account No.

TRA:

Annexation Number:

Santa Clarita Valley Water - CLWA

Based on their 2019-20 Tax Sharing Ratios

Santa Clarita Valley Water - CLWA

302.01

13975 2019-08

Accnt No.	. Taxing Agency	(1) Current Tax Share - AF49	(2) = (1) / Total Percent	(3) Proposed Dist Share	(4) = (2) * (3) Alloc of Dist Share	(5) Allocation Adjustments	(6) = (1) + (5) New Net Share
001.05	LOS ANGELES COUNTY GENERAL	0.254001697	25.4002%	0.058113132	0.014760844	-0.015115762	0.238885935
001.20	L.A. COUNTY ACCUM CAP OUTLAY	0.000139622	0.0140%	0.058113132	0.000008113	0.000000000	0.000139622
003.01	L A COUNTY LIBRARY	0.029228491	2.9228%	0.058113132	0.001698559	-0.001698559	0.027529932
005.25	ROAD DIST # 5	0.007526505	0.7527%	0.058113132	0.000437388	-0.000437388	0.007089117
007.30	CONSOL. FIRE PRO.DIST.OF L.A.CO.	0.181754207	18.1754%	0.058113132	0.010562306	-0.010562306	0.171191901
007.31	L A C FIRE-FFW	0.005967772	0.5968%	0.058113132	0.000346805	0.000000000	0.005967772
019.40	CO LIGHTING MAINT DIST NO 1687	0.011028499	1.1028%	0.058113132	0.000640900	-0.000640900	0.010387599
030.10	L.A.CO.FL.CON.DR.IMP.DIST.MAINT.	0.002283900	0.2284%	0.058113132	0.000132724	-0.000132724	0.002151176
030.70	LA CO FLOOD CONTROL MAINT	0.012925510	1.2926%	0.058113132	0.000751141	-0.000751141	0.012174369
061.80	GREATER L A CO VECTOR CONTROL	0.000315669	0.0316%	0.058113132	0.000018344	-0.000018344	0.000297325
400.00	EDUCATIONAL REV AUGMENTATION FD	0.049275408	4.9275%	0.058113132	0.002863548	Exempt	0.049275408
400.01	EDUCATIONAL AUG FD IMPOUND	0.131877650	13.1878%	0.058113132	0.007663823	Exempt	0.131877650
400.15	COUNTY SCHOOL SERVICES	0.001730459	0.1730%	0.058113132	0.000100562	Exempt	0.001730459
400.21	CHILDREN'S INSTIL TUITION FUND	0.003434497	0.3434%	0.058113132	0.000199589	Exempt	0.003434497
581.01	NEWHALL SCHOOL DISTRICT	0.101185867	10.1186%	0.058113132	0.005880227	Exempt	0.101185867
581.06	CO.SCH.SERV.FD NEWHALL	0.009702254	0.9702%	0.058113132	0.000563828	Exempt	0.009702254
581.07	DEV.CTR. HDCPD.MINOR-NEWHALL	0.001068004	0.1068%	0.058113132	0.000062065	Exempt	0.001068004
757.02	HART WILLIAM S UNION HIGH	0.098790591	9.8791%	0.058113132	0.005741030	Exempt	0.098790591
757.06	CO.SCH.SERV.FD HART, WILLIAM S.	0.000411779	0.0412%	0.058113132	0.000023929	Exempt	0.000411779
757.07	HART, WILLIAM SELEM SCHOOL FUND	0.051980565	5.1981%	0.058113132	0.003020753	Exempt	0.051980565
814.04	SANTA CLARITA COMMUNITY COLLEGE	0.045371054	4.5371%	0.058113132	0.002636654	Exempt	0.045371054
302.01	Santa Clarita Valley Water - CLWA	0.000000000	0.0000%	0.058113132	0.000000000	0.000000000	0.029357124
	Total	1.000000000	100.0000%		0.058113132	-0.029357124	1.000000000

⁽¹⁾ Current share as reflected in the Auditor's ATI distribution in AF 49. Must total 1.000000000.

⁽²⁾ Must total 100%.

⁽³⁾ Weighted average water district share as verified by Auditor.

⁽⁴⁾ Must total share reflected in Column (3).

⁽⁵⁾ Reflects exemption for school entities and County general fund obligation for debt service and FFW.

⁽⁶⁾ Final share distributions to be reflected in tax transfer resolution.

Account No.

TRA: **Annexation Number:**

Santa Clarita Valley Water - CLWA

Based on their 2019-20 Tax Sharing Ratios

Santa Clarita Valley Water - CLWA

302.01

13979 2019-08

Acent No.	. Taxing Agency	(1) Current Tax Share - AF49	(2) = (1) / Total Percent	(3) Proposed Dist Share	(4) = (2) * (3) Alloc of Dist Share	(5) Allocation Adjustments	(6) = (1) + (5) New Net Share
001.05	LOS ANGELES COUNTY GENERAL	0.229373159	22.9373%	0.058113132	0.013329602	-0.013650646	0.215722513
001.20	L.A. COUNTY ACCUM CAP OUTLAY	0.000135651	0.0136%	0.058113132	0.000007883	0.000000000	0.000135651
003.01	L A COUNTY LIBRARY	0.027794804	2.7795%	0.058113132	0.001615243	-0.001615243	0.026179561
005.25	ROAD DIST # 5	0.007223390	0.7223%	0.058113132	0.000419773	-0.000419773	0.006803617
007.30	CONSOL. FIRE PRO.DIST.OF L.A.CO.	0.181786500	18.1787%	0.058113132	0.010564182	-0.010564182	0.171222318
007.31	L A C FIRE-FFW	0.005388823	0.5389%	0.058113132	0.000313161	0.000000000	0.005388823
019.40	CO LIGHTING MAINT DIST NO 1687	0.010991048	1.0991%	0.058113132	0.000638724	-0.000638724	0.010352324
030.10	L.A.CO.FL.CON.DR.IMP.DIST.MAINT.	0.002162880	0.2163%	0.058113132	0.000125691	-0.000125691	0.002037189
030.70	LA CO FLOOD CONTROL MAINT	0.012191364	1.2191%	0.058113132	0.000708478	-0.000708478	0.011482886
061.80	GREATER L A CO VECTOR CONTROL	0.000315725	0.0316%	0.058113132	0.000018347	-0.000018347	0.000297378
067.35	STA CLRTA VLY SANIT DIS OF LA CO	0.030133208	3.0133%	0.058113132	0.001751135	-0.001751135	0.028382073
400.00	EDUCATIONAL REV AUGMENTATION FD	0.059887469	5.9887%	0.058113132	0.003480248	Exempt	0.059887469
400.01	EDUCATIONAL AUG FD IMPOUND	0.131877650	13.1878%	0.058113132	0.007663823	Exempt	0.131877650
400.15	COUNTY SCHOOL SERVICES	0.001666570	0.1667%	0.058113132	0.000096849	Exempt	0.001666570
400.21	CHILDREN'S INSTIL TUITION FUND	0.003294382	0.3294%	0.058113132	0.000191446	Exempt	0.003294382
581.01	NEWHALL SCHOOL DISTRICT	0.097009864	9.7010%	0.058113132	0.005637547	Exempt	0.097009864
581.06	CO.SCH.SERV.FD NEWHALL	0.009301785	0.9302%	0.058113132	0.000540555	Exempt	0.009301785
581.07	DEV.CTR. HDCPD.MINOR-NEWHALL	0.001027072	0.1027%	0.058113132	0.000059686	Exempt	0.001027072
757.02	HART WILLIAM S UNION HIGH	0.094703796	9.4704%	0.058113132	0.005503534	Exempt	0.094703796
757.06	CO.SCH.SERV.FD HART, WILLIAM S.	0.000387574	0.0388%	0.058113132	0.000022523	Exempt	0.000387574
757.07	HART, WILLIAM SELEM SCHOOL FUND	0.049842063	4.9842%	0.058113132	0.002896478	Exempt	0.049842063
814.04	SANTA CLARITA COMMUNITY COLLEGE	0.043505223	4.3505%	0.058113132	0.002528224	Exempt	0.043505223
302.01	Santa Clarita Valley Water - CLWA	0.000000000	0.0000%	0.058113132	0.000000000	0.000000000	0.029492219
	Total	1.000000000	100.0000%		0.058113132	-0.029492219	1.000000000

⁽¹⁾ Current share as reflected in the Auditor's ATI distribution in AF 49. Must total 1.000000000.

⁽²⁾ Must total 100%.

⁽³⁾ Weighted average water district share as verified by Auditor.

⁽⁴⁾ Must total share reflected in Column (3).

⁽⁵⁾ Reflects exemption for school entities and County general fund obligation for debt service and FFW.

⁽⁶⁾ Final share distributions to be reflected in tax transfer resolution.

Annexation To: Account No.

TRA:

Annexation Number:

Santa Clarita Valley Water - CLWA

Based on their 2019-20 Tax Sharing Ratios

Santa Clarita Valley Water - CLWA

302.01 14076 2019-08

Line	Acent No.	Taxing Agency	(1) Current Tax Share - AF49	(2) = (1) / Total Percent	(3) Proposed Dist Share	(4) = (2) * (3) Alloc of Dist Share	(5) Allocation Adjustments	(6) = (1) + (5) New Net Share
	004.05	LOS ANGELES COUNTY GENERAL	0.244786063	24.4786%	0.058113132	0.014225295	-0.014567585	0.230218478
2	001.05 001.20	L.A. COUNTY ACCUM CAP OUTLAY	0.000139622	0.0140%	0.058113132	0.000008113	0.000000000	0.000139622
3	003.01	L A COUNTY LIBRARY	0.028274909	2.8275%	0.058113132	0.001643143	-0.001643143	0.026631766
3	005.01	ROAD DIST # 5	0.007391853	0.7392%	0.058113132	0.000429563	-0.000429563	0.006962290
5	003.23	CONSOL. FIRE PRO.DIST.OF L.A.CO.	0.181786500	18.1787%	0.058113132	0.010564182	-0.010564182	0.171222318
6	007.31	L A C FIRE-FFW	0.005750460	0.5750%	0.058113132	0.000334177	0.000000000	0.005750460
7	019.40	CO LIGHTING MAINT DIST NO 1687	0.010940700	1.0941%	0.058113132	0.000635798	-0.000635798	0.010304902
8	030.10	L.A.CO.FL.CON.DR.IMP.DIST.MAINT.	0.002284306	0.2284%	0.058113132	0.000132748	-0.000132748	0.002151558
9	030.70	USU. 10 E.A.GO. I E.GOV. BICHMINITI		0.000740245	-0.000740245	0.011997763		
10	061.80	GREATER L A CO VECTOR CONTROL	0.000315725			-0.000018347		
11	067.35	STA CLRTA VLY SANIT DIS OF LA CO	0.010763726	1.0764%	0.058113132	0.000625513	-0.000625513	0.010138213
12	400.00	EDUCATIONAL REV AUGMENTATION FD	0.049275408	4.9275%	0.058113132	0.002863548	Exempt	0.049275408
13	400.01	EDUCATIONAL AUG FD IMPOUND	0.131877650	13.1878%	0.058113132	0.007663823	Exempt	0.131877650
14	400.15	COUNTY SCHOOL SERVICES	0.001730459	0.1730%	0.058113132	0.000100562	Exempt	0.001730459
15	400.21	CHILDREN'S INSTIL TUITION FUND	0.003434497	0.3434%	0.058113132	0.000199589	Exempt	0.003434497
16	581.01	NEWHALL SCHOOL DISTRICT	0.101185867	10.1186%	0.058113132	0.005880227	Exempt	0.101185867
17	581.06	CO.SCH.SERV.FD NEWHALL	0.009702254	0.9702%	0.058113132	0.000563828	Exempt	0.009702254
18	581.07	DEV.CTR. HDCPD.MINOR-NEWHALL	0.001068004	0.1068%	0.058113132	0.000062065	Exempt	0.001068004
19	757.02	HART WILLIAM S UNION HIGH	0.098790591	9.8791%	0.058113132	0.005741030	Exempt	0.098790591
20	757.06	CO.SCH.SERV.FD HART, WILLIAM S.	0.000411779	0.0412%	0.058113132	0.000023929	Exempt	0.000411779
21	757.07	HART, WILLIAM SELEM SCHOOL FUND	0.051980565	5.1981%	0.058113132	0.003020753	Exempt	0.051980565
22	814.04	SANTA CLARITA COMMUNITY COLLEGE	0.045371054	4.5371%	0.058113132	0.002636654	Exempt	0.045371054
	302.01	Santa Clarita Valley Water - CLWA	0.000000000	0.0000%	0.058113132	0.000000000	0.000000000	0.029357124
		Total	1.000000000	100.0000%		0.058113132	-0.029357124	1.000000000

⁽¹⁾ Current share as reflected in the Auditor's ATI distribution in AF 49. Must total 1.000000000.

⁽²⁾ Must total 100%.

⁽³⁾ Weighted average water district share as verified by Auditor.

⁽⁴⁾ Must total share reflected in Column (3).

⁽⁵⁾ Reflects exemption for school entities and County general fund obligation for debt service and FFW.

⁽⁶⁾ Final share distributions to be reflected in tax transfer resolution.

Account No.

TRA: **Annexation Number:**

Santa Clarita Valley Water - CLWA

Based on their 2019-20 Tax Sharing Ratios

Santa Clarita Valley Water - CLWA

302.01 14128

2019-08

Line	Accnt No. Taxing Agency		(1) Current Tax Share - AF49	(2) = (1) / Total Percent	(3) Proposed Dist Share	(4) = (2) * (3) Alloc of Dist Share	(5) Allocation Adjustments	(6) = (1) + (5) New Net Share
1	001.05	LOS ANGELES COUNTY GENERAL	0.227362223	22.7362%	0.058113132	0.013212739	-0.013533783	0.213828440
2	001.20	L.A. COUNTY ACCUM CAP OUTLAY	0.000135651	0.0136%	0.058113132	0.000007883	0.000000000	0.000135651
3	003.01	L A COUNTY LIBRARY	0.027881806	2.7882%	0.058113132	0.001620299	-0.001620299	0.026261507
4	005.25	ROAD DIST # 5	0.007383292	0.7383%	0.058113132	0.000429066	-0.000429066	0.006954226
5	007.30	CONSOL. FIRE PRO.DIST.OF L.A.CO.	0.181817068	18.1817%	0.058113132	0.010565959	-0.010565959	0.171251109
6	007.31	7.31 L A C FIRE-FFW 0.005388823 0.5389% 0.058113132 0.000313161 0		0.000000000	0.005388823			
7	019.40	CO LIGHTING MAINT DIST NO 1687	0.011951280	1.1951%	0.058113132	0.000694526	-0.000694526	0.011256754
8	030.10	L.A.CO.FL.CON.DR.IMP.DIST.MAINT.	0.002210759	0.2211%	0.058113132	0.000128474	-0.000128474	0.002082285
9	030.70	LA CO FLOOD CONTROL MAINT	NT 0.012242676 1.2243% 0.058113132 0.000711460 -0.0007114		-0.000711460	0.011531216		
10	061.80	GREATER L A CO VECTOR CONTROL	R CONTROL 0.000322714 0.0323% 0.058113132 0.000018753 -0.000018		-0.000018753	0.000303961		
11	067.35	STA CLRTA VLY SANIT DIS OF LA CO	0.030800260	3.0800%	0.058113132	0.001789899	-0.001789899	0.029010361
12	400.00	EDUCATIONAL REV AUGMENTATION FD	0.059887469	5.9887%	0.058113132	0.003480248	Exempt	0.059887469
13	400.01	EDUCATIONAL AUG FD IMPOUND	0.131877650	13.1878%	0.058113132	0.007663823	Exempt	0.131877650
14	400.15	COUNTY SCHOOL SERVICES	0.001666570	0.1667%	0.058113132	0.000096849	Exempt	0.001666570
15	400.21	CHILDREN'S INSTIL TUITION FUND	0.003294382	0.3294%	0.058113132	0.000191446	Exempt	0.003294382
16	581.01	NEWHALL SCHOOL DISTRICT	0.097009864	9.7010%	0.058113132	0.005637547	Exempt	0.097009864
17	581.06	CO.SCH.SERV.FD NEWHALL	0.009301785	0.9302%	0.058113132	0.000540555	Exempt	0.009301785
18	581.07	DEV.CTR. HDCPD.MINOR-NEWHALL	0.001027072	0.1027%	0.058113132	0.000059686	Exempt	0.001027072
19	757.02	HART WILLIAM S UNION HIGH	0.094703796	9.4704%	0.058113132	0.005503534	Exempt	0.094703796
20	757.06	CO.SCH.SERV.FD HART,WILLIAM S.	0.000387574	0.0388%	0.058113132	0.000022523	Exempt	0.000387574
21	757.07	HART, WILLIAM SELEM SCHOOL FUND	0.049842063	4.9842%	0.058113132	0.002896478	Exempt	0.049842063
22	814.04	SANTA CLARITA COMMUNITY COLLEGE	0.043505223	4.3505%	0.058113132	0.002528224	Exempt	0.043505223
	302.01	Santa Clarita Valley Water - CLWA	0.000000000	0.0000%	0.058113132	0.000000000	0.000000000	0.029492219
		Total	1.000000000	100.0000%		0.058113132	-0.029492219	1.000000000

⁽¹⁾ Current share as reflected in the Auditor's ATI distribution in AF 49. Must total 1.000000000.

⁽²⁾ Must total 100%.

⁽³⁾ Weighted average water district share as verified by Auditor.

⁽⁴⁾ Must total share reflected in Column (3).

⁽⁵⁾ Reflects exemption for school entities and County general fund obligation for debt service and FFW.

⁽⁶⁾ Final share distributions to be reflected in tax transfer resolution.

Account No.

TRA:

Annexation Number:

Santa Clarita Valley Water - CLWA

Based on their 2019-20 Tax Sharing Ratios

Santa Clarita Valley Water - CLWA

302.01 14148

2019-08

	Based on their 2019-20 Tax Sharing Ratios		(4)	(2) = (4) / Total	$(3) \qquad (4) = (2) * (3)$		(5)	(6) = (1) + (5)
Line	Acent No.	Taxing Agency	(1) Current Tax Share - AF49	(2) = (1) / Total Percent	Proposed Dist Share	Alloc of Dist Share	Allocation Adjustments	New Net Share
1	001.05	LOS ANGELES COUNTY GENERAL	0.243124411	24.3124%	0.058113132	0.014128731	-0.014471021	0.228653390
2	001.20	L.A. COUNTY ACCUM CAP OUTLAY	0.000139622	0.0140%	0.058113132	0.000008113	0.000000000	0.000139622
3	003.01	L A COUNTY LIBRARY	0.028372539	2.8373%	0.058113132	0.001648817	-0.001648817	0.026723722
4	005.25	ROAD DIST # 5	0.007555484	0.7555%	0.058113132	0.000439072	-0.000439072	0.007116412
5	007.30	CONSOL. FIRE PRO.DIST.OF L.A.CO.	0.181817068	18.1817%	0.058113132	0.010565959	-0.010565959	0.171251109
6	007.31	L A C FIRE-FFW	0.005750460	0.5750%	0.058113132	0.000334177	0.000000000	0.005750460
7	019.40	CO LIGHTING MAINT DIST NO 1687	0.011951280	1.1951%	0.058113132	0.000694526	-0.000694526	0.011256754
8	030.10	L.A.CO.FL.CON.DR.IMP.DIST.MAINT.	0.002334873	0.2335%	0.058113132	0.000135686	-0.000135686	0.002199187
9	030.70	LA CO FLOOD CONTROL MAINT	0.012801421	1.2801%	0.058113132	0.000743930	-0.000743930	0.012057491
10	061.80	GREATER L A CO VECTOR CONTROL	0.000322714	0.0323%	0.058113132	0.000018753	-0.000018753	0.000303961
11	067.35	STA CLRTA VLY SANIT DIS OF LA CO	0.011002000	1.1002%	0.058113132	0.000639360	-0.000639360	0.010362640
12	400.00	EDUCATIONAL REV AUGMENTATION FD	0.049275408	4.9275%	0.058113132	0.002863548	Exempt	0.049275408
13	400.01	EDUCATIONAL AUG FD IMPOUND	0.131877650	13.1878%	0.058113132	0.007663823	Exempt	0.131877650
14	400.15	COUNTY SCHOOL SERVICES	0.001730459	0.1730%	0.058113132	0.000100562	Exempt	0.001730459
15	400.21	CHILDREN'S INSTIL TUITION FUND	0.003434497	0.3434%	0.058113132	0.000199589	Exempt	0.003434497
16	581.01	NEWHALL SCHOOL DISTRICT	0.101185867	10.1186%	0.058113132	0.005880227	Exempt	0.101185867
17	581.06	CO.SCH.SERV.FD NEWHALL	0.009702254	0.9702%	0.058113132	0.000563828	Exempt	0.009702254
18	581.07	DEV.CTR. HDCPD.MINOR-NEWHALL	0.001068004	0.1068%	0.058113132	0.000062065	Exempt	0.001068004
19	757.02	HART WILLIAM S UNION HIGH	0.098790591	9.8791%	0.058113132	0.005741030	Exempt	0.098790591
20	757.06	CO.SCH.SERV.FD HART,WILLIAM S.	0.000411779	0.0412%	0.058113132	0.000023929	Exempt	0.000411779
21	757.07	HART, WILLIAM SELEM SCHOOL FUND	0.051980565	5.1981%	0.058113132	0.003020753	Exempt	0.051980565
22	814.04	SANTA CLARITA COMMUNITY COLLEGE	0.045371054	4.5371%	0.058113132	0.002636654	Exempt	0.045371054
	302.01	Santa Clarita Valley Water - CLWA	0.000000000	0.0000%	0.058113132	0.000000000	0.000000000	0.029357124
		Total	1.000000000	100.0000%		0.058113132	-0.029357124	1.00000000

⁽¹⁾ Current share as reflected in the Auditor's ATI distribution in AF 49. Must total 1.000000000.

⁽²⁾ Must total 100%.

⁽³⁾ Weighted average water district share as verified by Auditor.

⁽⁴⁾ Must total share reflected in Column (3).

⁽⁵⁾ Reflects exemption for school entities and County general fund obligation for debt service and FFW.

⁽⁶⁾ Final share distributions to be reflected in tax transfer resolution.

Account No.

TRA:

Annexation Number:

Santa Clarita Valley Water - CLWA

Based on their 2019-20 Tax Sharing Ratios

Santa Clarita Valley Water - CLWA

302.01 14280

2019-08

Line	Accnt No. Taxing Agency		(1) Current Tax Share - AF49	(2) = (1) / Total Percent	(3) Proposed Dist Share	(4) = (2) * (3) Alloc of Dist Share	(5) Allocation Adjustments	(6) = (1) + (5) New Net Share
1	001.05	LOS ANGELES COUNTY GENERAL	0.243124411	24.3124%	0.058113132	0.014128731	-0.014471021	0.228653390
2	001.20	L.A. COUNTY ACCUM CAP OUTLAY	0.000139622	0.0140%	0.058113132	0.000008113	0.000000000	0.000139622
3	003.01	L A COUNTY LIBRARY	0.028372539	2.8373%	0.058113132	0.001648817	-0.001648817	0.026723722
4	005.25	ROAD DIST # 5	0.007555484	0.7555%	0.058113132	0.000439072	-0.000439072	0.007116412
5	007.30	007.30 CONSOL, FIRE PRO.DIST.OF L.A.CO.		18.1817%	0.058113132	0.010565959	-0.010565959	0.171251109
6	007.31 LACFIRE-FFW		0.005750460	0.5750%	0.058113132	0.000334177	0.000000000	0.005750460
7	019.40 CO LIGHTING MAINT DIST NO 1687		0.011951280	1.1951%	0.058113132	0.000694526	-0.000694526	0.011256754
8	030.10	L.A.CO.FL.CON.DR.IMP.DIST.MAINT.	0.002334873	0.2335%	0.058113132	0.000135686	-0.000135686	0.002199187
9	030.70	LA CO FLOOD CONTROL MAINT	0.012801421	1.2801%	0.058113132	0.000743930	-0.000743930	0.012057491
10	061.80	GREATER L A CO VECTOR CONTROL	0.000322714	0.0323%	0.058113132	0.000018753	-0.000018753	0.000303961
11	067.35	STA CLRTA VLY SANIT DIS OF LA CO	0.011002000	1.1002%	0.058113132	0.000639360	-0.000639360	0.010362640
12	400.00	EDUCATIONAL REV AUGMENTATION FD	0.049275408	4.9275%	0.058113132	0.002863548	Exempt	0.049275408
13	400.01	EDUCATIONAL AUG FD IMPOUND	0.131877650	13.1878%	0.058113132	0.007663823	Exempt	0.131877650
. 14	400.15	COUNTY SCHOOL SERVICES	0.001730459	0.1730%	0.058113132	0.000100562	Exempt	0.001730459
15	400.21	CHILDREN'S INSTIL TUITION FUND	0.003434497	0.3434%	0.058113132	0.000199589	Exempt	0.003434497
16	581.01	NEWHALL SCHOOL DISTRICT	0.101185867	10.1186%	0.058113132	0.005880227	Exempt	0.101185867
17	581.06	CO.SCH.SERV.FD NEWHALL	0.009702254	0.9702%	0.058113132	0.000563828	Exempt	0.009702254
18	581.07	DEV.CTR. HDCPD.MINOR-NEWHALL	0.001068004	0.1068%	0.058113132	0.000062065	Exempt	0.001068004
19	757.02	HART WILLIAM S UNION HIGH	0.098790591	9.8791%	0.058113132	0.005741030	Exempt	0.098790591
20	757.06	CO.SCH.SERV.FD HART, WILLIAM S.	0.000411779	0.0412%	0.058113132	0.000023929	Exempt	0.000411779
21	757.07	HART, WILLIAM SELEM SCHOOL FUND	0.051980565	5.1981%	0.058113132	0.003020753	Exempt	0.051980565
22	814.04	SANTA CLARITA COMMUNITY COLLEGE	0.045371054	4.5371%	0.058113132	0.002636654	Exempt	0.045371054
	302.01	Santa Clarita Valley Water - CLWA	0.000000000	0.0000%	0.058113132	0.000000000	0.000000000	0.029357124
		Total	1.000000000	100.0000%		0.058113132	-0.029357124	1.000000000

⁽¹⁾ Current share as reflected in the Auditor's ATI distribution in AF 49. Must total 1.000000000.

⁽²⁾ Must total 100%.

⁽³⁾ Weighted average water district share as verified by Auditor.

⁽⁴⁾ Must total share reflected in Column (3).

⁽⁵⁾ Reflects exemption for school entities and County general fund obligation for debt service and FFW.

⁽⁶⁾ Final share distributions to be reflected in tax transfer resolution.

Annexation To: Account No.

TRA:

Annexation Number:

Santa Clarita Valley Water - CLWA

Based on their 2019-20 Tax Sharing Ratios

Santa Clarita Valley Water - CLWA

302.01 14282

2019-08

	Based on their 2019-20 Tax Sharing Ratios		(1)	(2) = (1) / Total	(3)	(4) = (2) * (3)	(5)	(6) = (1) + (5)
			Current Tax		Proposed	Alloc of	Allocation	New
Line	Acent No.	Taxing Agency	Share - AF49	Percent	Dist Share	Dist Share	Adjustments	Net Share
1	001.05	LOS ANGELES COUNTY GENERAL	0.227362223	22.7362%	0.058113132	0.013212739	-0.013533783	0.213828440
2	001.20	L.A. COUNTY ACCUM CAP OUTLAY	0.000135651	0.0136%	0.058113132	0.000007883	0.000000000	0.000135651
3	003.01	L A COUNTY LIBRARY	0.027881806	2.7882%	0.058113132	0.001620299	-0.001620299	0.026261507
4	005.25	ROAD DIST # 5	0.007383292	0.7383%	0.058113132	0.000429066	-0.000429066	0.006954226
5	007.30	CONSOL. FIRE PRO.DIST.OF L.A.CO.	0.181817068	18.1817%	0.058113132	0.010565959	-0.010565959	0.171251109
6	007.31	L A C FIRE-FFW	0.005388823	0.5389%	0.058113132	0.000313161	0.000000000	0.005388823
7	019.40	CO LIGHTING MAINT DIST NO 1687	0.011951280	1.1951%	0.058113132	0.000694526	-0.000694526	0.011256754
8	030.10	L.A.CO.FL.CON.DR.IMP.DIST.MAINT.	0.002210759	0.2211%	0.058113132	0.000128474	-0.000128474	0.002082285
9	030.70	LA CO FLOOD CONTROL MAINT	0.012242676	1.2243%	0.058113132	0.000711460	-0.000711460	0.011531216
10	061.80	GREATER L A CO VECTOR CONTROL	R L A CO VECTOR CONTROL 0.000322714 0.0323% 0.058		0.058113132	0.000018753	-0.000018753	0.000303961
11	067.35	STA CLRTA VLY SANIT DIS OF LA CO	0.030800260	3.0800%	0.058113132	0.001789899	-0.001789899	0.029010361
12	400.00	EDUCATIONAL REV AUGMENTATION FD	0.059887469	5.9887%	0.058113132	0.003480248	Exempt	0.059887469
13	400.01	EDUCATIONAL AUG FD IMPOUND	0.131877650	13.1878%	0.058113132	0.007663823	Exempt	0.131877650
14	400.15	COUNTY SCHOOL SERVICES	0.001666570	0.1667%	0.058113132	0.000096849	Exempt	0.001666570
15	400.21	CHILDREN'S INSTIL TUITION FUND	0.003294382	0.3294%	0.058113132	0.000191446	Exempt	0.003294382
16	581.01	NEWHALL SCHOOL DISTRICT	0.097009864	9.7010%	0.058113132	0.005637547	Exempt	0.097009864
17	581.06	CO.SCH.SERV.FD NEWHALL	0.009301785	0.9302%	0.058113132	0.000540555	Exempt	0.009301785
18	581.07	DEV.CTR. HDCPD.MINOR-NEWHALL	0.001027072	0.1027%	0.058113132	0.000059686	Exempt	0.001027072
19	757.02	HART WILLIAM S UNION HIGH	0.094703796	9.4704%	0.058113132	0.005503534	Exempt	0.094703796
20	757.06	CO.SCH.SERV.FD HART, WILLIAM S.	0.000387574	0.0388%	0.058113132	0.000022523	Exempt	0.000387574
21	757.07	HART, WILLIAM SELEM SCHOOL FUND	0.049842063	4.9842%	0.058113132	0.002896478	Exempt	0.049842063
22	814.04	SANTA CLARITA COMMUNITY COLLEGE	0.043505223	4.3505%	0.058113132	0.002528224	Exempt	0.043505223
	302.01	Santa Clarita Valley Water - CLWA	0.000000000	0.0000%	0.058113132	0.000000000	0.000000000	0.029492219
		Total	1.000000000	100.0000%		0.058113132	-0.029492219	1.000000000

⁽¹⁾ Current share as reflected in the Auditor's ATI distribution in AF 49. Must total 1.000000000.

⁽²⁾ Must total 100%.

⁽³⁾ Weighted average water district share as verified by Auditor.

⁽⁴⁾ Must total share reflected in Column (3).

⁽⁵⁾ Reflects exemption for school entities and County general fund obligation for debt service and FFW.

⁽⁶⁾ Final share distributions to be reflected in tax transfer resolution.

Account No.

TRA:

Annexation Number:

Santa Clarita Valley Water - CLWA

Based on their 2019-20 Tax Sharing Ratios

Santa Clarita Valley Water - CLWA

302.01 14617

2019-08

Line	Accnt No. Taxing Agency		(1) Current Tax Share - AF49	(2) = (1) / Total Percent	(3) Proposed Dist Share	(4) = (2) * (3) Alloc of Dist Share	(5) Allocation Adjustments	(6) = (1) + (5) New Net Share
1	001.05	LOS ANGELES COUNTY GENERAL	0.249199758	24.9200%	0.058113132	0.014481789	-0.014836707	0.234363051
2	001.20	L.A. COUNTY ACCUM CAP OUTLAY	0.000139622	0.0140%	0.058113132	0.000008113	0.000000000	0.000139622
3	003.01	L A COUNTY LIBRARY	0.028688898	2.8689%	0.058113132	0.001667201	-0.001667201	0.027021697
4	005.25	ROAD DIST # 5	0.007387557	0.7388%	0.058113132	0.000429314	-0.000429314	0.006958243
5	007.30	CONSOL. FIRE PRO.DIST.OF L.A.CO.	0.178398804	17.8399%	0.058113132	0.010367313	-0.010367313	0.168031491
6	007.31 LACFIRE-FFW		0.005967772	0.5968%	0.058113132	0.000346805	0.000000000	0.005967772
7	019.40	CO LIGHTING MAINT DIST NO 1687	0.011028499	1.1028%	0.058113132	0.000640900	-0.000640900	0.010387599
8	030.10	L.A.CO.FL.CON.DR.IMP.DIST.MAINT.	0.002241737	0.2242%	0.058113132	0.000130274	-0.000130274	0.002111463
9	030.70 LA CO FLOOD CONTROL MAINT		0.012686890	1.2687%	0.058113132	0.000737274	-0.000737274	0.011949616
10	061.80	GREATER L A CO VECTOR CONTROL	0.000309842	0.0310%	0.058113132	0.000018005	-0.000018005	0.000291837
11	067.35	STA CLRTA VLY SANIT DIS OF LA CO	0.009122493	0.9122%	0.058113132	0.000530136	-0.000530136	0.008592357
12	400.00	EDUCATIONAL REV AUGMENTATION FD	0.049275408	4.9275%	0.058113132	0.002863548	Exempt	0.049275408
13	400.01		0.131877650	13.1878%	0.058113132	0.007663823	Exempt	0.131877650
14	400.15	COUNTY SCHOOL SERVICES	0.001730459	0.1730%	0.058113132	0.000100562	Exempt	0.001730459
15	400.21	CHILDREN'S INSTIL TUITION FUND	0.003434497	0.3434%	0.058113132	0.000199589	Exempt	0.003434497
16	581.01	NEWHALL SCHOOL DISTRICT	0.101185867	10.1186%	0.058113132	0.005880227	Exempt	0.101185867
17	581.06	CO.SCH.SERV.FD NEWHALL	0.009702254	0.9702%	0.058113132	0.000563828	Exempt	0.009702254
18	581.07	DEV.CTR. HDCPD.MINOR-NEWHALL	0.001068004	0.1068%	0.058113132	0.000062065	Exempt	0.001068004
19	757.02	HART WILLIAM S UNION HIGH	0.098790591	9.8791%	0.058113132	0.005741030	Exempt	0.098790591
20	757.06	CO.SCH.SERV.FD HART,WILLIAM S.	0.000411779	0.0412%	0.058113132	0.000023929	Exempt	0.000411779
21	757.07	HART, WILLIAM SELEM SCHOOL FUND	0.051980565	5.1981%	0.058113132	0.003020753	Exempt	0.051980565
22	814.04	SANTA CLARITA COMMUNITY COLLEGE	0.045371054	4.5371%	0.058113132	0.002636654	Exempt	0.045371054
	302.01	Santa Clarita Valley Water - CLWA	0.000000000	0.0000%	0.058113132	0.000000000	0.000000000	0.029357124
		Total	1.000000000	100.0000%		0.058113132	-0.029357124	1.000000000

⁽¹⁾ Current share as reflected in the Auditor's ATI distribution in AF 49. Must total 1.000000000.

⁽²⁾ Must total 100%.

⁽³⁾ Weighted average water district share as verified by Auditor.

⁽⁴⁾ Must total share reflected in Column (3).

⁽⁵⁾ Reflects exemption for school entities and County general fund obligation for debt service and FFW.

⁽⁶⁾ Final share distributions to be reflected in tax transfer resolution.

Annexation To: Account No.

TRA:

Annexation Number:

Santa Clarita Valley Water - CLWA

Based on their 2019-20 Tax Sharing Ratios

Santa Clarita Valley Water - CLWA

302.01 15546 2019-08

	based on their 2015-20 Tax Sharing Natios		(1)	(2) = (1) / Total	(3)	(4) = (2) * (3)	(5)	(6) = (1) + (5)
Line	Acent No.	Taxing Agency	Current Tax Share - AF49	Percent	Proposed Dist Share	Alloc of Dist Share	Allocation Adjustments	New Net Share
1	001.05	LOS ANGELES COUNTY GENERAL	0.244741531	24.4742%	0.058113132	0.014222706	-0.014564996	0.230176535
2	001.20	L.A. COUNTY ACCUM CAP OUTLAY	M CAP OUTLAY 0.000139622		0.058113132	0.000008113	0.000000000	0.000139622
3	003.01	L A COUNTY LIBRARY	0.028269886	2.8270%	0.058113132	0.001642851	-0.001642851	0.026627035
4	005.25	ROAD DIST # 5	0.007390539	0.7391%	0.058113132	0.000429487	-0.000429487	0.006961052
5	007.30	CONSOL. FIRE PRO.DIST.OF L.A.CO.	0.181754207	18.1754%	0.058113132	0.010562306	-0.010562306	0.171191901
6	007.31	L A C FIRE-FFW	0.005750460	0.5750%	0.058113132	0.000334177	0.000000000	0.005750460
7	019.40	CO LIGHTING MAINT DIST NO 1687	0.011028499	1.1028%	0.058113132	0.000640900	-0.000640900	0.010387599
8	030.10	L.A.CO.FL.CON.DR.IMP.DIST.MAINT.	0.002283900	0.2284%	0.058113132	0.000132724	-0.000132724	0.002151176
9	030.70	LA CO FLOOD CONTROL MAINT	0.012735745	1.2736%	6% 0.058113132 0.000740114 -0.0		-0.000740114	0.011995631
10	061.80	GREATER L A CO VECTOR CONTROL	0.000315669	0.0316%	0.058113132	0.000018344	-0.000018344	0.000297325
11	067.35	STA CLRTA VLY SANIT DIS OF LA CO	0.010761814	1.0762%	0.058113132	0.000625402	-0.000625402	0.010136412
12	400.00	EDUCATIONAL REV AUGMENTATION FD	0.049275408	4.9275%	0.058113132	0.002863548	Exempt	0.049275408
13	400.01	EDUCATIONAL AUG FD IMPOUND	0.131877650	13.1878%	0.058113132	0.007663823	Exempt	0.131877650
14	400.15	COUNTY SCHOOL SERVICES	0.001730459	0.1730%	0.058113132	0.000100562	Exempt	0.001730459
15	400.21	CHILDREN'S INSTIL TUITION FUND	0.003434497	0.3434%	0.058113132	0.000199589	Exempt	0.003434497
16	581.01	NEWHALL SCHOOL DISTRICT	0.101185867	10.1186%	0.058113132	0.005880227	Exempt	0.101185867
17	581.06	CO.SCH.SERV.FD NEWHALL	0.009702254	0.9702%	0.058113132	0.000563828	Exempt	0.009702254
18	581.07	DEV.CTR. HDCPD.MINOR-NEWHALL	0.001068004	0.1068%	0.058113132	0.000062065	Exempt	0.001068004
19	757.02	HART WILLIAM S UNION HIGH	0.098790591	9.8791%	0.058113132	0.005741030	Exempt	0.098790591
20	757.06	CO.SCH.SERV.FD HART, WILLIAM S.	0.000411779	0.0412%	0.058113132	0.000023929	Exempt	0.000411779
21	757.07	HART, WILLIAM SELEM SCHOOL FUND	0.051980565	5.1981%	0.058113132	0.003020753	Exempt	0.051980565
22	814.04	SANTA CLARITA COMMUNITY COLLEGE	0.045371054	4.5371%	0.058113132	0.002636654	Exempt	0.045371054
	302.01	Santa Clarita Valley Water - CLWA	0.000000000	0.0000%	0.058113132	0.000000000	0.000000000	0.029357124
		Total	1.00000000	100.0000%		0.058113132	-0.029357124	1.000000000

⁽¹⁾ Current share as reflected in the Auditor's ATI distribution in AF 49. Must total 1.000000000.

⁽²⁾ Must total 100%.

⁽³⁾ Weighted average water district share as verified by Auditor.

⁽⁴⁾ Must total share reflected in Column (3).

⁽⁵⁾ Reflects exemption for school entities and County general fund obligation for debt service and FFW.

⁽⁶⁾ Final share distributions to be reflected in tax transfer resolution.

Account No.

TRA:

Annexation Number:

Santa Clarita Valley Water - CLWA

Based on their 2019-20 Tax Sharing Ratios

Santa Clarita Valley Water - CLWA

302.01 15552

2019-08

Line	Acent No.	Taxing Agency	(1) (2) = (1) / Total Current Tax Share - AF49 Percent	(3) Proposed Dist Share	(4) = (2) * (3) Alloc of Dist Share	(5) Allocation Adjustments	(6) = (1) + (5) New Net Share	
1	001.05	LOS ANGELES COUNTY GENERAL	0.250335238	25.0335%	0.058113132	0.014547774	-0.014890064	0.235445174
2	001.20	L.A. COUNTY ACCUM CAP OUTLAY	0.000139622	0.0140%	0.058113132	0.000008113	0.000000000	0.000139622
3	003.01	L A COUNTY LIBRARY	0.028900824	2.8901%	0.058113132	0.001679517	-0.001679517	0.027221307
4	005.25	ROAD DIST # 5	0.007555484	0.7555%	0.058113132	0.000439072	-0.000439072	0.007116412
5	007.30	CONSOL. FIRE PRO.DIST.OF L.A.CO.	0.185810671	18.5811%	0.058113132	0.010798040	-0.010798040	0.175012631
6	007.31	L A C FIRE-FFW	0.005750460	0.5750%	0.058113132	0.000334177	0.000000000	0.005750460
7	030.10	L.A.CO.FL.CON.DR.IMP.DIST.MAINT.	0.002334873	0.2335%	0.058113132	0.000135686	-0.000135686	0.002199187
8	030.70	LA CO FLOOD CONTROL MAINT	0.013019986	1.3020%	0.058113132	0.000756632	-0.000756632	0.012263354
9	061.80	GREATER L A CO VECTOR CONTROL	0.000322714	0.0323%	0.058113132	0.000018753	-0.000018753	0.000303961
10	067.35	STA CLRTA VLY SANIT DIS OF LA CO	0.011002000	1.1002%	0.058113132	0.000639360	-0.000639360	0.010362640
11	400.00	EDUCATIONAL REV AUGMENTATION FD	0.049275408	4.9275%	0.058113132	0.002863548	Exempt	0.049275408
12	400.01	EDUCATIONAL AUG FD IMPOUND	0.131877650	13.1878%	0.058113132	0.007663823	Exempt	0.131877650
13	400.15	COUNTY SCHOOL SERVICES	0.001730459	0.1730%	0.058113132	0.000100562	Exempt	0.001730459
14	400.21	CHILDREN'S INSTIL TUITION FUND	0.003434497	0.3434%	0.058113132	0.000199589	Exempt	0.003434497
15	581.01	NEWHALL SCHOOL DISTRICT	0.101185867	10.1186%	0.058113132	0.005880227	Exempt	0.101185867
16	581.06	CO.SCH.SERV.FD NEWHALL	0.009702254	0.9702%	0.058113132	0.000563828	Exempt	0.009702254
17	581.07	DEV.CTR. HDCPD.MINOR-NEWHALL	0.001068004	0.1068%	0.058113132	0.000062065	Exempt	0.001068004
18	757.02	HART WILLIAM S UNION HIGH	0.098790591	9.8791%	0.058113132	0.005741030	Exempt	0.098790591
19	757.06	CO.SCH.SERV.FD HART, WILLIAM S.	0.000411779	0.0412%	0.058113132	0.000023929	Exempt	0.000411779
20	757.07	HART, WILLIAM SELEM SCHOOL FUND	0.051980565	5.1981%	0.058113132	0.003020753	Exempt	0.051980565
21	814.04	SANTA CLARITA COMMUNITY COLLEGE	0.045371054	4.5371%	0.058113132	0.002636654	Exempt	0.045371054
	302.01	Santa Clarita Valley Water - CLWA	0.000000000	0.0000%	0.058113132	0.000000000	0.000000000	0.029357124
		Total	1.000000000	100.0000%		0.058113132	-0.029357124	1.000000000

⁽¹⁾ Current share as reflected in the Auditor's ATI distribution in AF 49. Must total 1.000000000.

⁽²⁾ Must total 100%.

⁽³⁾ Weighted average water district share as verified by Auditor.

⁽⁴⁾ Must total share reflected in Column (3).

⁽⁵⁾ Reflects exemption for school entities and County general fund obligation for debt service and FFW.

⁽⁶⁾ Final share distributions to be reflected in tax transfer resolution.

Annexation To: Account No.

TRA:

Annexation Number:

Santa Clarita Valley Water - CLWA

Based on their 2019-20 Tax Sharing Ratios

Santa Clarita Valley Water - CLWA

(2) = (1) / Total

(4) = (2) * (3)

(3)

(5)

(6) = (1) + (5)

302.01 16322 2019-08

(1)

Line	Acent No.	Taxing Agency	Current Tax Share - AF49	nt Tax Pro - AF49 Percent Dist	Proposed Dist Share	Alloc of Dist Share	Allocation Adjustments	New Net Share
1	001.05	LOS ANGELES COUNTY GENERAL	0.249199758	24.9200%	0.058113132	0.014481789	-0.014836707	0.234363051
2	001.20	L.A. COUNTY ACCUM CAP OUTLAY	0.000139622	0.0140%	0.058113132	0.000008113	0.000000000	0.000139622
3	003.01	L A COUNTY LIBRARY	0.028688898	2.8689%	0.058113132	0.001667201	-0.001667201	0.027021697
4	005.25	ROAD DIST # 5	0.007387557	0.7388%	0.058113132	0.000429314	-0.000429314	0.006958243
5	007.30	CONSOL. FIRE PRO.DIST.OF L.A.CO.	0.178398804	17.8399%	0.058113132	0.010367313	-0.010367313	0.168031491
6	007.31	LACFIRE-FFW 0.005967772 0.5968% 0.058113132 0.000346805		0.000000000	0.005967772			
7	019.40	CO LIGHTING MAINT DIST NO 1687	IGHTING MAINT DIST NO 1687 0.011028499 1.1028% 0.058113132 0.000640900		-0.000640900	0.010387599		
8	8 030.10 L.A.CO.FL.CON.DR.IMP.DIST.MAINT. 0.002241737		0.2242%	0.058113132	0.000130274	-0.000130274	0.002111463	
9	030.70	LA CO FLOOD CONTROL MAINT	0.012686890	1.2687%	0.058113132	0.000737274	-0.000737274	0.011949616
10	0 061.80 GREATER LA CO VECTOR CONTROL 0.000309842 0		0.0310%	0.058113132	0.000018005	-0.000018005	0.000291837	
11	067.35	STA CLRTA VLY SANIT DIS OF LA CO	0.009122493	0.9122%	0.058113132	0.000530136	-0.000530136	0.049275408 0.131877650
12	400.00	EDUCATIONAL REV AUGMENTATION FD	0.049275408	4.9275%	0.058113132	0.002863548	Exempt	
13	400.01	EDUCATIONAL AUG FD IMPOUND	0.131877650	13.1878%	0.058113132	0.007663823	Exempt	
14	400.15	COUNTY SCHOOL SERVICES	0.001730459	0.1730%	0.058113132	0.000100562	Exempt	0.001730459
15	400.21	CHILDREN'S INSTIL TUITION FUND	0.003434497	0.3434%	0.058113132	0.000199589	Exempt	0.003434497
16	581.01	NEWHALL SCHOOL DISTRICT	0.101185867	10.1186%	0.058113132	0.005880227	Exempt	0.101185867
17	581.06	CO.SCH.SERV.FD NEWHALL	0.009702254	0.9702%	0.058113132	0.000563828	Exempt	0.009702254
18	581.07	DEV.CTR. HDCPD.MINOR-NEWHALL	0.001068004	0.1068%	0.058113132	0.000062065	Exempt	0.001068004
19	757.02	HART WILLIAM S UNION HIGH	0.098790591	9.8791%	0.058113132	0.005741030	Exempt	0.098790591
20	757.06	CO.SCH.SERV.FD HART,WILLIAM S.	0.000411779	0.0412%	0.058113132	0.000023929	Exempt	0.000411779
21	757.07	HART, WILLIAM SELEM SCHOOL FUND	0.051980565	5.1981%	0.058113132	0.003020753	Exempt	0.051980565
22	814.04	SANTA CLARITA COMMUNITY COLLEGE	0.045371054	4.5371%	0.058113132	0.002636654	Exempt	0.045371054
	302.01	Santa Clarita Valley Water - CLWA	0.000000000	0.0000%	0.058113132	0.000000000	0.000000000	0.029357124
		Total	1.000000000	100.0000%		0.058113132	-0.029357124	1.000000000

⁽¹⁾ Current share as reflected in the Auditor's ATI distribution in AF 49. Must total 1.000000000.

⁽²⁾ Must total 100%.

⁽³⁾ Weighted average water district share as verified by Auditor.

⁽⁴⁾ Must total share reflected in Column (3).

⁽⁵⁾ Reflects exemption for school entities and County general fund obligation for debt service and FFW.

⁽⁶⁾ Final share distributions to be reflected in tax transfer resolution.

[This page intentionally left blank.]



NOTICE OF FILING

Commission Jerry Gladbach Chair

Donald Dear 1st Vice-Chair

Gerard McCallum 2nd Vice-Chair

Kathryn Barger Richard Close Margaret Finlay John Mirisch David Ryu Hilda Solis

Alternate Members
Lori Brogin-Falley
Sheila Kuehl
David Lesser
Judith Mitchell
Joseph Ruzicka
Vacant
(City of Los Angeles)

Staff
Paul Novak
Executive Officer

Adriana Romo Deputy Executive Officer

Amber De La Torre Doug Dorado Adriana Flores Michael Henderson Alisha O'Brien

80 South Lake Avenue Suite 870 Pasadena, CA 91101 Phone: 626/204-6500 Fax: 626/204-6507

www.lalafco.org

Los Angeles County Supervisor Kathryn Barger
Los Angeles County Chief Executive Office
Consolidated Fire Protection District
Newhall School District
Greater Los Angeles County Vector Control District
Antelope Valley Resource Conservation District
Santa Clarita Valley Sanitation District of Los Angeles County
Los Angeles County Office of Education

LAFCO File: Annexation No. 2019-08 to the Santa Clarita Valley Water Agency and Amendment to the Santa Clarita Valley Water Agency Sphere of Influence

Pursuant to Government Code Section 56658, notice is hereby given that an application for the proposed annexation listed above has been received by the Local Agency Formation Commission (LAFCO). The application proposes to annex approximately 349± acres of uninhabited territory to the Santa Clarita Water Agency. The affected territory is generally located southwest of the intersection of Old Rock Road and Valencia Boulevard, in Los Angeles County unincorporated territory near the City of Santa Clarita.

The proposal application, map, and legal description are attached for your review. Please submit comments, if any, to the LAFCO office by March 16, 2020.

Pursuant to Government Code section 56662(a) the Commission may make determinations upon the proposed annexation without notice and hearing and may waive protest hearing if the affected territory is uninhabited, no affected local agency has submitted a written demand for notice and hearing during the 10-days following this notice, and satisfactory proof has been provided to LAFCO that all the landowners within the affected territory have given their written consent to the proposed annexation.

If you have any questions about this proposal, please contact this office at (626)204-6500.

Date: January 14, 2020

Doug Dorado Government Analyst

Enc.

[This page intentionally left blank.]

and the second second to the second s



Commission Jerry Gladbach Chair

January 14, 2020

Donald Dear 1stVice-Chair

Gerard McCallum 2nd Vice-Chair

Kathryn Barger Richard Close Margaret Finlay John Mirisch David Ryu Hilda Solis

Alternate Members
Lori Brogin-Falley
Sheila Kuehl
David Lesser
Judith Mitchell
Joseph Ruzicka
Vacant
(City of Los Angeles)

Staff Paul Novak Executive Officer

Adriana Romo
Deputy Executive Officer

Amber De La Torre Doug Dorado Adriana Flores Michael Henderson Alisha O'Brien

80 South Lake Avenue Suite 870 Pasadena, CA 91101 Phone: 626/204-6500 Fax: 626/204-6507

www.lalafco.org

Mr. Rex Hartline
Office of County Assessor
301 Kenneth Hahn Hall of Administration
500 West Temple Street
Los Angeles, CA 90012

Subject: Annexation No. 2019-08 to the Santa Clarita Valley Water Agency and Amendment to the Santa Clarita Valley Water Agency Sphere of

Influence

Dear Mr. Hartline:

Pursuant to Revenue and Taxation Code Section 99.1, LAFCO hereby requests that you cause a report to be prepared which identifies the total assessed valuations (secured and unsecured) for the territory outlined on the enclosed map and legal description.

LAFCO further requests, upon completion of said report, that you forward the information to Guy Zelenski of the Auditor-Controller's office for a determination of the amount of property tax revenue generated within the subject territory.

Sincerely,

Doug Dorado

Government Analyst

Enc:

[This page intentionally left blank.]

PROPERTY TAX TRANSFER WORKSHEET

SEC	TION I		Date:	January 14, 2020	
A. V	Designation Valley Water		ffected agency (ies):	Annexation No. 2019-08 to	the Santa Clarita
B.	Related juri	sdictional chan	iges:		
C.	Additional	information:			
SEC	TION 2 (to b	pe completed by	y Assessor): Da	ite:	
A.	Current Yea	ır:			
B.			Net Assessed Valu (Current)	ue Net Assessed Valu (Prior)	ıe
F					
-					
C.	Adjacent TI	₹A:			
D.	Please fur	nish a list of al	l affected Assessor p	parcels to LAFCO.	
E.	Assessor's F	ees:			
	No. of Parc	els:	Tot	tal:	
SEC'	TION 3 (to	be completed b	y Auditor): Dat	ite:	
	Com	putation of tax	transfer (attached)		
	Long Form:		Short Forn	n: ———	

[This page intentionally left blank.]

EXHIBIT "A" ANNEXATION NO. 2019-02 TO SANTA CLARITA VALLEY WATER AGENCY

All that real property in the County of Los Angeles, State of California, more particularly described as follows:

Commencing at the northwesterly terminus of that course in the northeasterly line of Pico Project No. 1 shown on map filed in Book 94 Pages 2 through 4 inclusive, of Record of Survey, in the Office of said County Recorder, as having a bearing and distance of North 54°20′17″ West 8,850.91 feet, and for the purpose of this description shall bear North 54°08′31″ West;

Thence southeasterly along said northeasterly line of Pico Project No. 1, South 54°08'31" East 5,590.23 feet to the northerly corner of the land described in document recorded July 30, 2004 as Instrument No. 04-1959178, of Official Records, in the Office of said County Recorder, said point being the True Point of Beginning;

- 1. Thence, continuing southeasterly along said northeasterly line of Pico Project No. 1, South 54°08'31" East 2,544.34 feet to the southerly corner of Lot 14, as shown on Licensed Surveyor's Map recorded in Book 25, Pages 6 through 20, inclusive of Record of Surveys, in the Office of said County Recorder;
- 2. Thence, southerly along the east line of protracted Section 30, Township 4 North, Ranch 16 West, San Bernardino Meridian, being in the Rancho San Francisco per map recorded in Book 1, Pages 521 and 522 of Patents, in the Office of said County Recorder, South 00°17'42" West 2,910.07 feet to the northeast corner of Section 31, said Township and Range:
- 3. Thence, westerly along the north line of the northeast quarter of the northeast quarter of said Section 34, North 89°42'04" West 1,320.00 feet to the northwest corner of the northeast quarter of the northeast quarter of said Section 31;
- 4. Thence, southerly along the west line of the northeast quarter of the northeast quarter of said Section 31, South 00°18'31" West 1,319.90 feet to the southeast corner of the northwest quarter of the northwest quarter of said Section 31;
- 5. Thence, westerly along the along the south line of the northwest quarter of the of the northeast quarter of said Section 31, thence North 89°42'01" West 1,320.00 feet to the southwest corner of the northwest quarter of the northwest quarter of said Section 31;
- 6. Thence, westerly along the north line of the southeast quarter of the northwest quarter of said Section 31, North 89°42′01″ West 1,320.00 feet to the northwest corner of the southeast quarter of the northwest quarter of said Section 31;
- 7. Thence, southerly along the west line of the southeast quarter of the northwest quarter of said Section 31, South 00°18'31" West 1,319.86 feet to the northeast corner of the west half of the southwest quarter of said Section 31;
- 8. Thence, southerly along the east line of the west half of the southwest quarter of said Section 31, South 00°18′31" West 871.05 feet to a point in the southwesterly line of Parcel 4 as shown on Parcel Map

1 | Page

No. 15955 filed in Book 188, Pages 90 through 95, inclusive of Parcel Maps, in the Office of said County Recorder:

- 9. Thence, northwesterly along said southwesterly line of Parcel 4, North 63°31'24" West 749.49 feet to the northwesterly terminus of said southwesterly line of Parcel 4;
- 10. Thence, northerly along the westerly line of said Parcel 4, North 01°35'45" West 439.71 feet;
- 11. Thence, leaving said westerly line of said Parcel 4, South 86°05'29" West 580.48 feet;
- 12. Thence, North 05°11'40" West 394.29 feet;
- ·13. Thence, North 74°10'00" East 623.92 feet to a point in said westerly line of said Parcel 4;
- 14. Thence, northerly along said westerly line of Parcel 4, North 01°35'45" West 1,439.47 feet to a point in the northerly line of Poe Parkway, 80.00 feet wide, as shown on map of Tract No. 33613 filed in Book 1242, Pages 1 through 18, inclusive of Maps, in the Office of said County Recorder, said point being the beginning of a non-tangent curve concave Southerly having a radius of 1,390.00 feet, a radial line through said point bears North 10°55'11" East;
- 15. Thence, leaving said westerly line of Parcel 4 and westerly along the southerly line of Lot 2 as described in document recorded November 21, 2003 as Instrument No. 03-3527963, of said Official Records, through a central angle of 08°43'08" an arc distance of 211.52 feet to the beginning of a non-tangent curve concave Easterly having a radius of 75.00 feet, a radial line through said point bears South 56°27'25" West;

Thence, along the westerly, northwesterly, northerly and northeasterly lines of said Lot 2 the following courses:

- 16. Northerly along said curve through a central angle of 77°06'10" an arc distance of 100.93 feet to the beginning of a reverse curve concave Northwesterly having a radius of 75.00 feet;
- 17. Northeasterly along said curve through a central angle of 25°10'40" an arc distance of 32.96 feet;
- 18. North 18°22'55" East 138.54 feet;
- 19. North 02°45'30" West 20.00 feet;
- 20. North 74°46'34" East 71.47 feet;
- 21. North 02°13'10" East 154.00 feet;
- 22. North 51°20'11" East 172.50 feet;
- 23. North 40°10'01" East 151.50 feet;
- 24. North 61°24'19" East 170.75 feet to the beginning of a tangent curve concave Southerly having a radius of 150.00 feet:

2 | Page

- 25. Southeasterly along said curve through a central angle of 89°11'35" an arc distance of 233.51 feet;
- 26. South 29°24'06" East 151.51 feet to a point in the southeasterly line of Parcel 5 as shown on Parcel Map No. 15955 filed in Book 188, Pages 90 through 95, inclusive of Parcel Maps, in the Office of said County Recorder;
- 27. Thence northeasterly along said southeasterly line of Parcel 5, North 60°35'54" East 1,314.39 feet to the southerly corner of Parcel 3 as described in document recorded December 1, 2000 as Instrument No. 00-1874523, of said Official Records;

Thence, along the northwesterly lines of last-mentioned Parcel 3 and along the westerly, northwesterly and northerly lines of Parcel 2 of said document recorded as Instrument No. 00-1874523, the following courses:

- 28. North 15°38'29" West 11.49 feet;
- 29. North 07°35'56" East 6.79 feet;
- 30. North 39°39'09" East 11.03 feet;
- 31. North 65°00'42" East 13.26 feet;
- 32. North 74°58'18" East 39.63 feet;
- 33. North 63°48'59" East 14.69 feet;
- 34. North 49°54'05" East 17.31 feet;
- 35. North 39°12'21" East 13.47 feet;
- 36. North 26°43'05" East 10.05 feet;
- 37. North 16°04'10" East 6.78 feet;
- 38. North 06°03'50" East 14.10 feet;
- 39. North 09°10'02" West 12.79 feet;
- 40. North 25°55'48" West 9.09 feet;
- 41. North 33°58'08" West 28.73 feet;
- 42. North 09°35'04" West 9.98 feet;
- 43. North 27°33'35" East 4.79 feet;
- 44. North 36°11'09" East 15.77 feet;

- 45. North 18°01'57" East 19.00 feet;
- 46. North 64°52'07" East 5.75 feet;
- 47. South 44°16'33" East 10.57 feet;
- 48. South 50°45'38" East 10.47 feet;
- 49. South 77°35'22" East 7.31 feet;
- 50. North 81°53'20" East 32.42 feet;
- 51. North 75°14'17" East 26.69 feet;
- 52. North 61°28'45" East 19.45 feet;
- 53. North 87°19'06" East 10.42 feet;
- 54. South 52°47'49" East 8.80 feet;
- 55. South 35°19'18" East 42.02 feet;
- 56. South 48°59'23" East 14.09 feet;
- 57. South 75°02'50" East 11.41 feet to a point in said southeasterly of Parcel 5 of Parcel Map No. 15955;
- 58. Thence, along said southerly line of Parcel 5 of Parcel Map No. 15955, North 60°35'54" East 1,977.22 feet to the most southerly corner of the land described in document recorded July 30, 2004 as Instrument No. 04-1959179, of said Official Records;

Thence, along the southwesterly lines of last-mentioned document, the following courses:

- 59. North 62°47'57" West 83.54 feet to the beginning of a non-tangent curve concave Northeasterly having a radius of 115.00 feet, a radial line through said point bears South 27°50'38" West;
- 60. Northwesterly along said curve through a central angle of 41°51'30" an arc distance of 84.02 feet;
- 61. North 20°17'52" West 115.85 feet;
- 62. North 39°04'45" West 24.46 feet;
- 63. North 10°02'57" West 120.06 feet;
- 64. North 32°07'31" West 194.83 feet;
- 65. North 23°23'31" West 118.00 feet;
- 66. North 36°44'31" West 112.00 feet;

4 | Page

- 67. North 75°45'39" West 54.27 feet;
- 68. North 48°39'32" West 236.67 feet to a point in the southeasterly line of Valencia Boulevard, as described in document recorded May 1, 2003 as Instrument No. 03-1251507, of said Official Records;
- 69. Thence, along said southeasterly line of Valencia Boulevard, South 49°24'33" West 62.85 feet to the beginning of a tangent curve concave Northwesterly having a radius of 2,460.00 feet;
- 70. Thence, continuing along said southeasterly line of Valencia Boulevard and southwesterly along said curve through a central angle of 06°08'55" an arc distance of 263.99 feet;
- 71. Thence, along the southwesterly line of said Valencia Boulevard, North 34°26'32" West 120.00 feet to a point in the southeasterly line of the land described in document recorded July 30, 2004 as Instrument No. 04-1959178, of said Official Records, said point being the beginning of a non-tangent curve concave Northwesterly having a radius of 2,340.00 feet, a radial line through said point bears South 34°26'32" East;
- 72. Thence, along said southeasterly line and southwesterly along said curve through a central angle of 00°13'04" an arc distance of 8.89 feet;

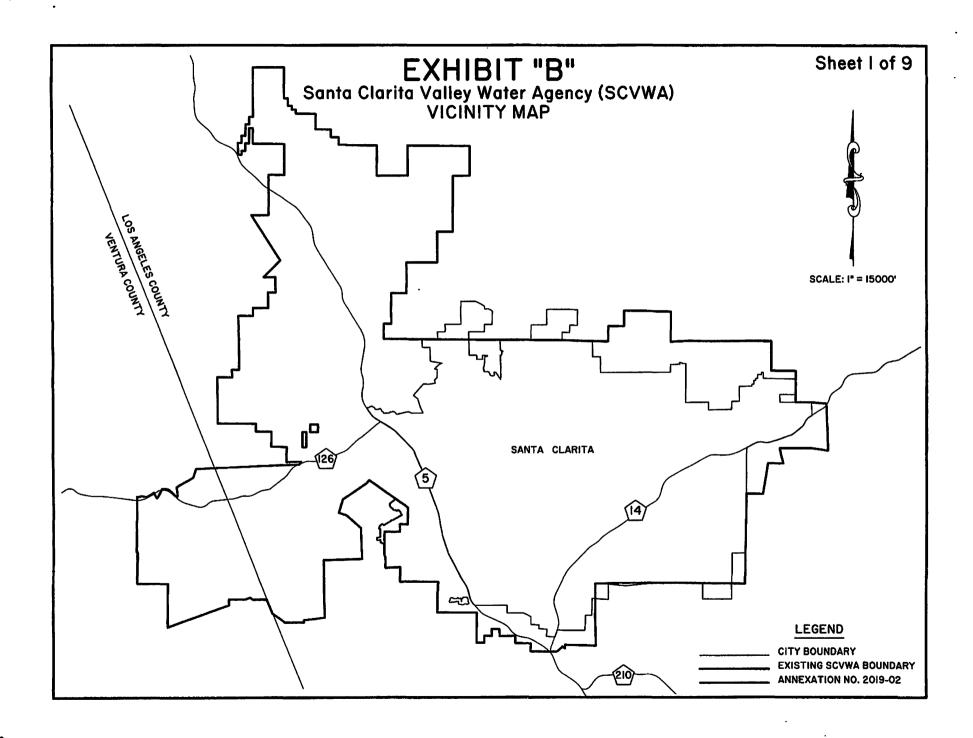
Thence, along the southwesterly lines of last-mentioned document, the following courses:

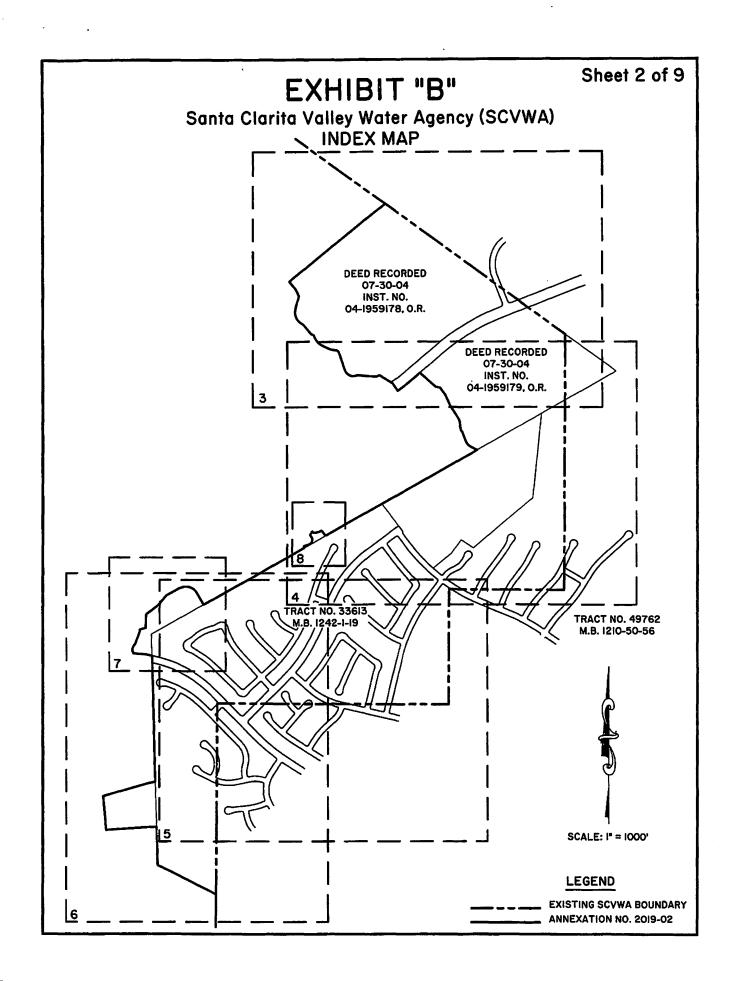
- 73. North 57°41'49" West 155.72 feet;
- 74. South 61°28'09" West 37.25 feet;
- 75. North 85°39'00" West 217.93 feet;
- 76. South 71°24'05" West 13.21 feet to the beginning of a tangent curve concave Northeasterly having a radius of 100.00 feet;
- 77. Northwesterly along said curve through a central angle of 89°23'05" an arc distance of 156.01 feet;
- 78. North 19°12'50" West 222.32 feet;
- 79. North 46°24'06" West 31.49 feet;
- 80. South 84°06'39" West 10.65 feet to the beginning of a tangent curve concave Northerly having a radius of 150.00 feet;
- 81. Westerly along said curve through a central angle of 31°37'48" an arc distance of 82.81 feet;
- 82. North 64°15'33" West 78.30 feet to the beginning of a tangent curve concave Northeasterly having a radius of 190.00 feet;
- 83. Northwesterly along said curve through a central angle of 41°49'32" an arc distance of 138.70 feet;
- 84. North 22°26'01" West 24.23 feet;

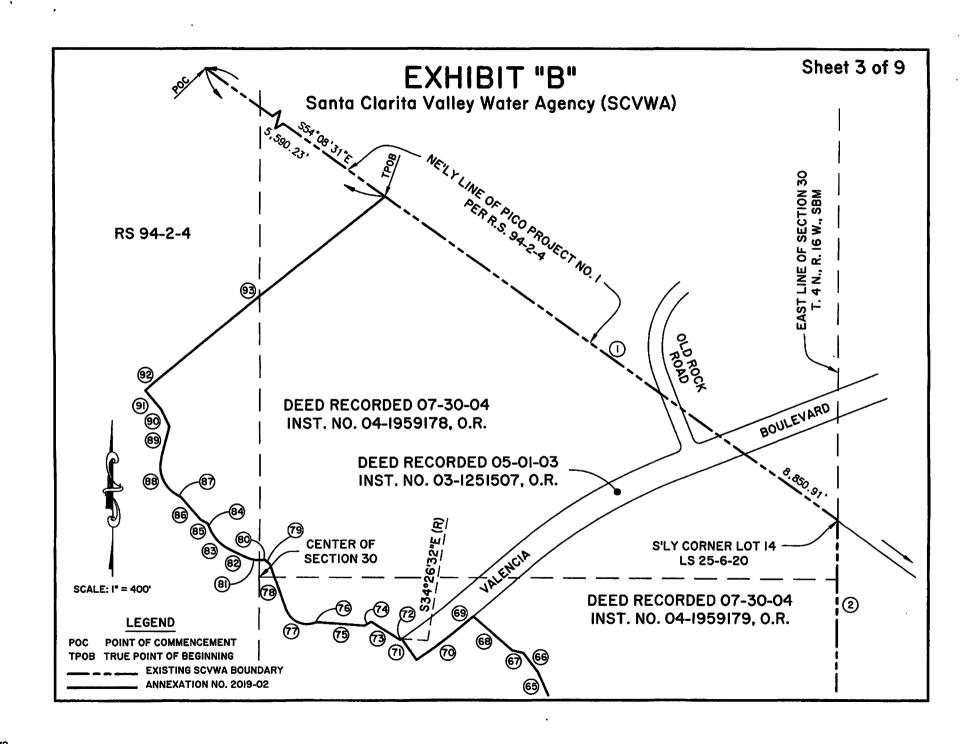
5 | Page

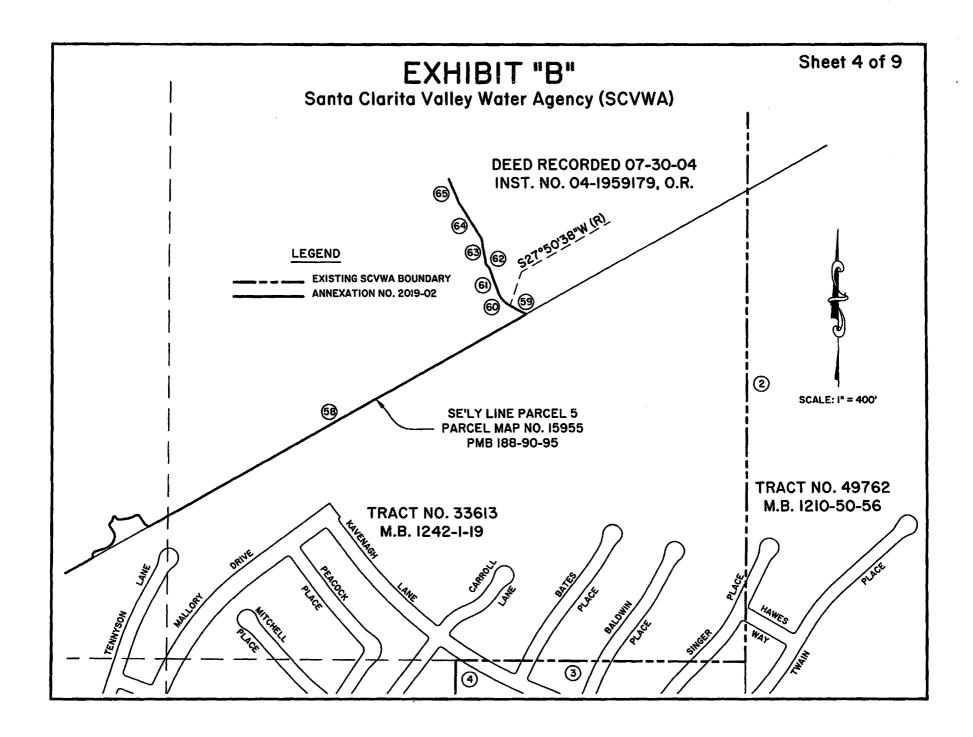
- 85. North 62°05'03" West 38.05 feet;
- 86. North 40°38'44" West 138.25 feet;
- 87. North 61°38'03" West 18.42 feet to the beginning of a tangent curve concave Northeasterly having a radius of 150.00 feet;
- 88. Northwesterly along said curve through a central angle of 76°30'07" an arc distance of 200.28 feet;
- 89. North 14°52'04" East 150.61 feet;
- 90. North 25°11'12" West 88.53 feet;
- 91. North 40°06'10" West 112.03 feet;
- 92. North 47°22'03" East 44.93 feet;
- 93. Thence, along the northwesterly line of last-mentioned document, North 51°21'48" East 1,368.97 feet to the **True Point of Beginning**.

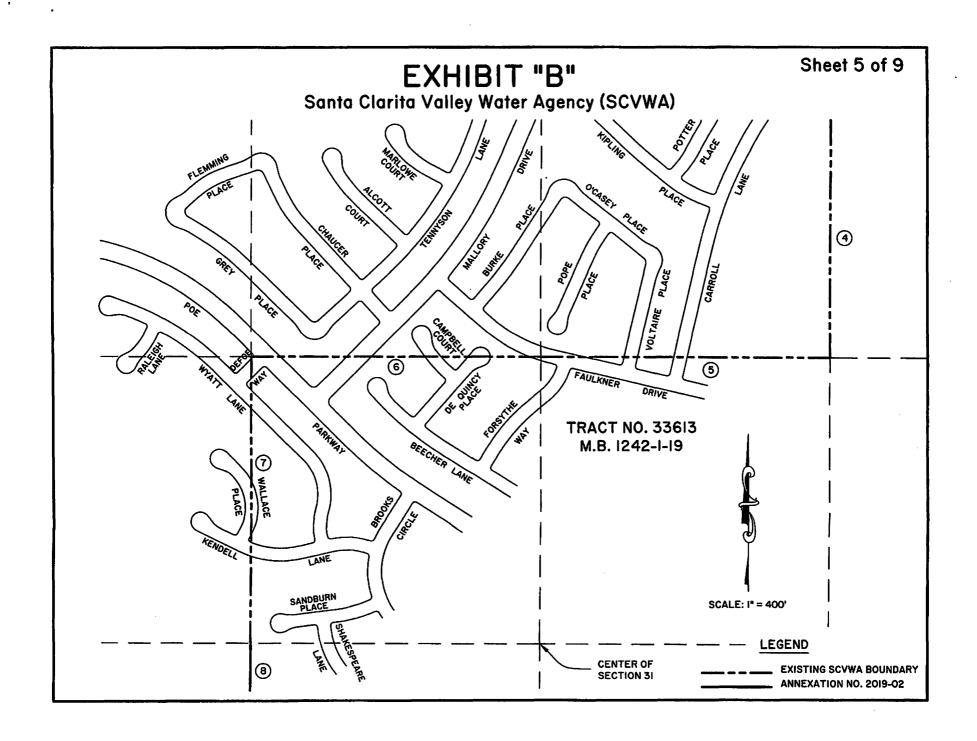
Area: 343.937 acres

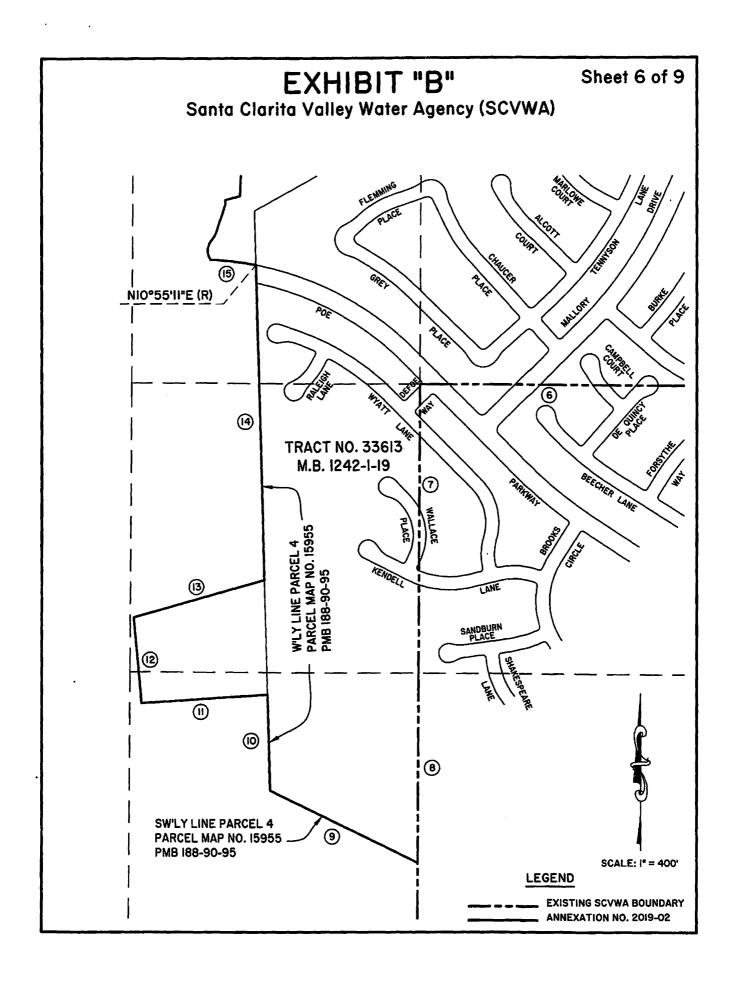


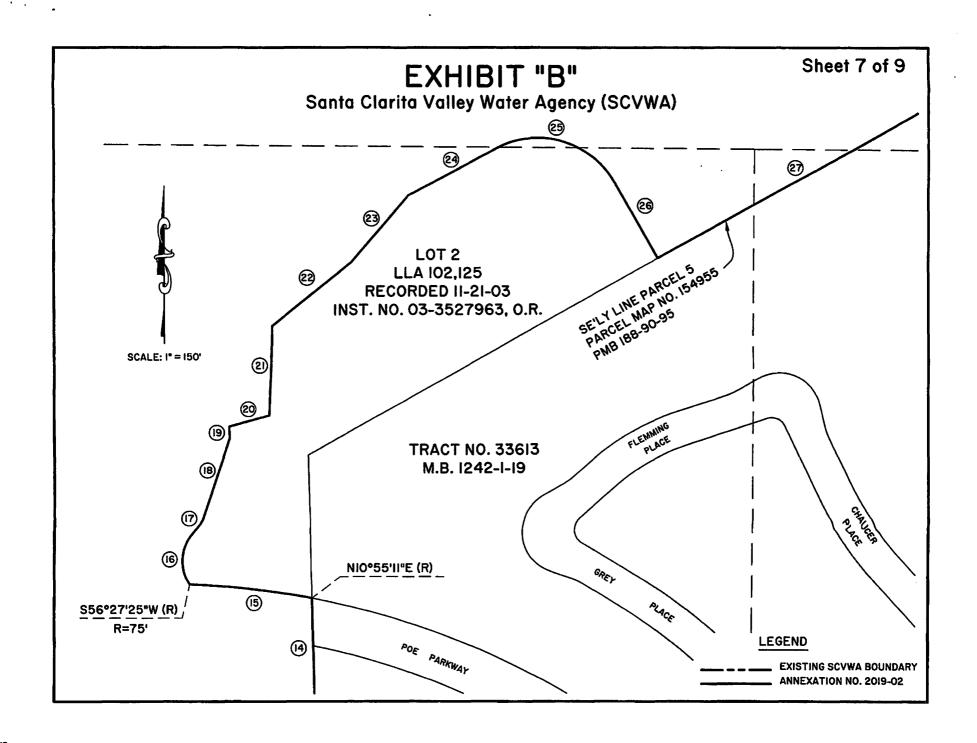


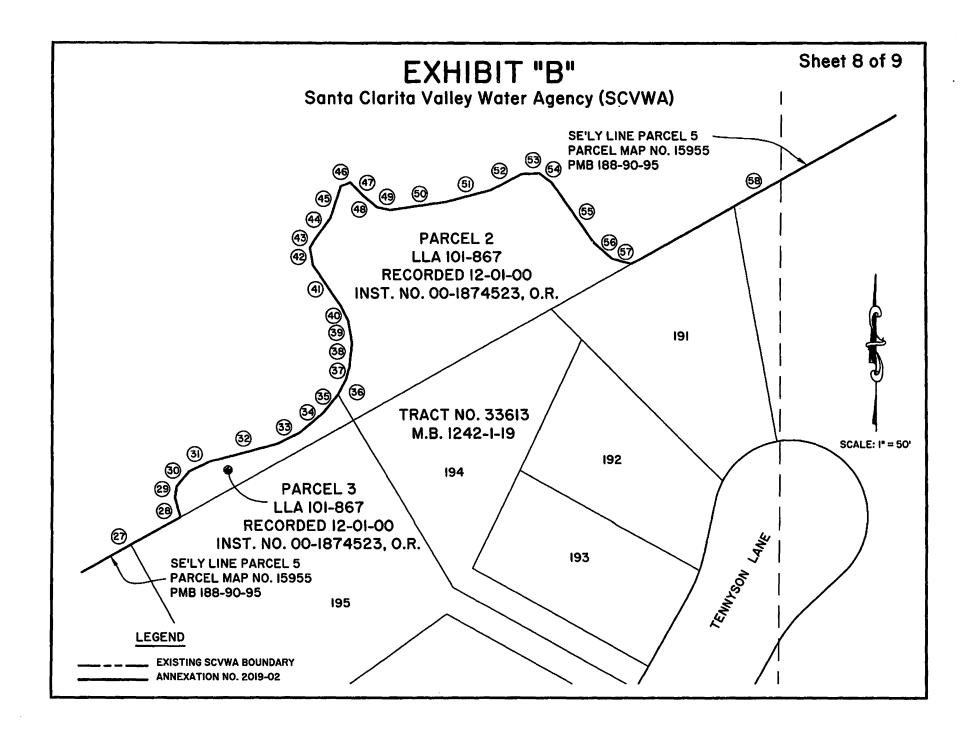












Sheet 9 of 9

EXHIBIT "B"

Santa Clarita Valley Water Agency (SCVWA)

	ANNOTATION	N TABLE	
COURSE	BEARING/DELTA	LENGTH	RADIUS
1	S54°08'31"E	2544.34'	
2	S00°17'42"W	2910.07'	
3	N89°42'04"W	1320.00'	
4	S00"18'31"W	1319.90'	
5	N89°42'01"W	1320.00'	
6	N89'42'01"W	1320.00'	
7	S0018'31"W	1319.86	
8	S0018'31"W	871.05'	
9	N63'31'24"W	749.49'	
10	N01°35'45"W	439.71	
11	S86'05'29"W	580.48'	
12	N0511'40"W	394.29'	
13	N74"10'00"E	623.92'	
14	N01°35'45"W	1439.47'	
15	08'43'08"	211.52'	1390.00'
16	77'06'10"	100.93'	75.00
17	25'10'40"	32.96'	75.00'
18	N18'22'55"E	138.54'	
19	N02°45'30"W	20.00'	
20	N74'46'34"E	71.47'	
21	N02"3'10"E	154.00'	
22	N51°20'11"E	172.50'	
23	N40"10'01"E	151.50	
24	N61°24'19"E	170.75'	
25	8911'35"	233.51'	150.00'
26	S29'24'06"E	151.51'	
27	N60'35'54"E	1314.39	
28	N15°38'29"W	11.49'	
29	N07'35'56"E	6.79'	
30	N39'39'09"E	11.03'	
31	N65'00'42"E	13.26'	
32	N74°58'18"E	39.63'	
33	N63°48'59"E	14.69'	
- 34	N49°54'05"E	17.31	
35	N39"12'21"E	13.47'	
36	N26'43'05"E	10.05'	
37	N16'04'10"E	6.78'	
38	N06°03'50"E	14.10'	
39	N0910'02"W	12.79'	
40	N25*55'48"W	9.09'	
41	N33'58'08"W	28.73'	
42	N09'35'04"W	9.98'	
43	N27'33'35"E	4.79'	
44	N36"11'09"E	15.77	
45	N18'01'57"E	19.00	
46	N64'52'07"E	5.75'	
47	S44"16'33"E	10.57	

	MOITATONNA	TABLE	
COURSE	BEARING/DELTA	LENGTH	RADIUS
48	S50'45'38"E	10.47'	
49	S77'35'22"E	7.31'	
50	N81°53'20"E	32.42'	
51	N75°14'17"E	26.69'	
52	N61°28'45"E	19.45'	
53	N8719'06"E	10.42'	
54	S52'47'49"E	8.80'	
55	S3519'18"E	42.02'	
56	S48'59'23"E	14.09'	
57	S75°02'50"E	11.41	
58	N60°35'54"E	1977.22'	
59	N62°47'57"W	83.54'	
60	41'51'30"	84.02'	115.00'
61	N2017'52"W	115.85'	
62	N39°04'45"W	24.46'	
63	N10°02'57"W	120.06'	
64	N32'07'31"W	194.83'	
65	N23'23'31"W	118.00'	
66	N36'44'31"W	112.00'	
67	N75°45'39"W	54.27'	
68	N48'39'32"W	236.67	
69	S49'24'33"W	62.85'	
70	06'08'55"	84.02'	2460.00'
71	N34'26'32"W	120.00'	2400.00
72	00"13"04"	8.89'	2340.00'
73	N57°41'49"W	155.72'	2340.00
74	S61*28'09"W	37.25'	
75	N85°39'00"W	217.93'	
76	\$71°24'05"W	13.21'	-
77	89*23'05"	156.01	100.00'
78	N1912'50"W	222.32'	100.00
79	N46°24'06"W	31.49'	
80	S84'06'39"W	10.65'	
81	31°37'48"	82.81	150.00'
82	N6415'33"W	78.30	130.00
83	41'49'32"	138.70	190.00'
84	N22'26'01"W	24.23'	190.00
85	N62'05'03"W	38.05°	
86	N40'38'44"W	138.25'	
87	N61°38'03"W		
88	76'30'07"	18.42' 200.28'	150.00'
89	N14'52'04"E		130.00
	N25"1'12"W	150.61	
90 91	N40°06'10"W	88.53'	
	N47'22'03"E	112.03'	
92	N51'21'48"E	44.93'	
93	NOIZI40 E	1368.97'	L

[This page intentionally left blank.]





APPLICATION TO INITIATE PROCEEDING FOR CHANGE OF ORGANIZATION/REORGANIZATION

(Pursuant to the Cortese-Knox-Hertzberg Local Government Reorganization Act of 2000, Division 3, Title 5, Commencing with Section 56000, of the Government Code)

1. LAFCO PROPOSAL DESIGNATION NO.: ANNEXATION #2019-08

2. PROPOSAL INITIATED BY:

Identify the party initiating this proposal (please check one).

Public Agency

Name of Public Agency: Santa Clarita Valley Water Agency Resolution Date: 12/1/19

Name and title: Matthew Stone, General Manager

Landowner / Registered Voter Petition

Name of Chief Petitioner: Name of Chief Petitioner:

Name of Chief Petitioner:

This party or parties shall be referred to herein as "the Applicant".

3. DESIGNATED CONTACT PERSON:

Name: Rick Vasilopulos Title: Associate Water Resources Planner

Address: 27234 Bouquet Canyon Road

City: Santa Clarita State: CA Zip Code: 91350

Telephone: 661-705-7912 E-Mail: rvasilopulos@scvwa.org

The Applicant is requested to notify LAFCO immediately of any changes in the designated contact person.

4. RELATED JURISDICTIONAL CHANGES "Affected Local Agencies" (Cities and/or Special Districts):

a. Santa Clarita Valley Water Agency Annexation Detachment SOI amendment

b. Santa Clarita Valley Water Agency Annexation Detachment SOI amendment

Attach additional sheets if necessary.



c.	Is the affected territory (any territory for which a change of organization, reorganization, or Sphere of Influence change is proposed) within the Sphere of Influence (SOI) of the city or special district into which it is proposed to be annexed? Yes Note: If the answer is "No," the Applicant must request an SOI amendment (4a-4d, above).
5.	LANDOWNERS:
a.	Number of landowners within the affected territory: 577 parcels owned by 561 landowners
b.	If less than 6 landowners, list: (see attached)
c.	Do the boundaries of the proposal conform to existing lines of assessment? Yes No
	If "No," explain: There are 70 parcels that lie partially within the SCV Water current boundary. There is also one parcel (APN #2826-009-104) which will be only partially annexed, as it is only a portion of a larger parcel.
d.	Does the proposal create any islands or corridors of unincorporated territory?
	Yes <u>No</u>
	If "Yes," explain:
e.	Total Assessed Land Value:
	\$408,113,137 Tax Roll Year: 2019 Date: 12/01/19
6.	REGISTERED VOTERS:
	Number of registered voters: +/- 550 As of: 12/01/19
	Note: State Law defines a proposed change of organization or reorganization as either "Uninhabited," in which case there are fewer than 12 registered voters in the affected territory, or "Inhabited" in which case there are 12 or more registered voters.



7. GENERAL INFORMATION:

a.	Location of affected territory:	
	The City of	
	or	
	Unincorporated Territory known as County of Los Angeles	
b.	Unified School District(s) name: N/A	address:
C.	Elementary School District(s) name:	address:
	Saugus Union School District	24930 Avenue Stanford, Santa Clarita, CA 91355
d.	High School District(s) name:	address:
	William S. Hart Union High School District	21380 Centre Pointe Pkwy, Santa Clarita, CA 91350
e.	Describe the location of the affected territory, including major that border or traverse the territory, natural features (water (existing development, utility corridors, flood/drainage chance characteristics that help identify the affected territory.	bodies, mountain ranges, etc.), man-made features
	The affected territory lies approximately 4,400' west of The South of Westridge Parkway. Valencia Boulevard runs thro south of West Ranch High School. The existing single family Parkway, Mallory Drive, Faulkner Drive, Tennyson Lane, Kassecondary roads; Kendall Lane, Wallace Place, Raleigh Lane, Place, Pope Place, Voltaire Place, Grey Place, Flemming Driv Place, Kipling Place, Waycott Way, Mitchell Place, Peacock I Place and Singer Place. The western boundary is currently of	ugh the northern part of the affected territory just of lots are located along the main streets of Poewenaugh Lane and Carol Lane and also along the Wyatt Lane, DefoeWay, Campbell Court, Burke Place, Alcott Court, Chaucer Place, Marlow Court, Ocasey Place, Potter Place, Clifton Place, Bates Place, Baldwin
f.	Size of affected territory: 349 ± acres	

open space.

There are 507 parcels fully within the annexation area. Of these, there are 20 vacant properties, 3 school sites, 5

HOA Landscape areas, 1 water utility site and 476 occupied single-family residences. There are also 68 additional

Provide a detailed description of the affected territory and existing land-uses, including, but not limited to: commercial, industrial, multi-family or single-family residential, institutional, active recreational, and/or passive

Page 3 of 17



occupied single-family residences, 1 landscape maintenance district and 1 HOA Landscape area that lie both inside and outside of the annexation area along the east and southern borders.

h. Provide a detailed description of the land uses surrounding the affected territory.

The affected territory is bordered by undeveloped open space to the west and single-family residences to the east. To the south is primarily undeveloped open space. The properties to the north consist of water utilities, single-family residences and an elementary school.

i. Provide a detailed description of the topography (flat, sloping, mountainous, etc.) of the affected territory.

The topography of the affected territory consists of moderately flat to moderately steep terrain.

j. Provide a detailed description of any natural boundaries (rivers, lakes, streambeds, mountain ranges, etc.) within or adjacent to the affected territory.

There are no natural boundaries within the affected territory.

k. Provide a detailed description of any proposed change of use to the affected territory, including any planned development and/or on-going construction.

There will be no change of use to the affected territory. All development of the affected territory has been completed.

I. Provide a detailed description of any flood control facilities (dams, reservoirs, flood control channels, debris basins, catch basins, etc.) within or adjacent to the affected territory.

There are currently no flood control facilities within or adjacent to the affected territory.

m. Explain why the proposal is necessary:

The reason for proposed Annexation, together with the proposed SOI amendment, is to comply with the requirements of SB 634, LAFCO Condition No. 9.

The Annexation will allow voters of the Annexation Area to participate in all applicable election activities of SCV Water, consistent with Section 11 of SB 634.

Additionally, the existing residents currently do not pay their portion of taxes imposed upon all other SCV Water customers.



POPULATION AND HOUSING:

Current Population: a.

2,039

Source: NASA SEDAC Population Estimation Service

Date: 12/1/2019

b. Proposed Population (if development is proposed): same

c. Proximity to existing populated areas: adjacent

d. Likelihood of significant growth in the affected territory within the next 10 years (please circle one):

no growth

modest growth

significant growth

e. Likelihood of significant growth in adjacent areas within the next 10 years (please circle one):

no growth

modest growth

significant growth

GOVERNMENT SERVICES: 9.

"Government services" refers to governmental services, whether or not those services would be provided by the local agency or agencies subject to the proposal. It also includes public facilities necessary to provide those services.

Estimate the present cost and describe the adequacy of government services and controls in the area:

No cost to the local governmental agency. The government service will remain the same as no construction is proposed.

Estimate the probable future need for government services (including public facilities) or controls in the area:

No future need.

If the proposal includes incorporation, formation, or annexation, what will be the effect of this proposal or c. exclusion and of alternative courses of action on the cost and adequacy of services and controls in the proposed area and adjacent areas?

No cost to the local government. The proposed area currently serviced by existing government entities.

If, as a result of this proposal, increased service demand exceeds the existing capacity, describe what will be done by the service provider to increase capacity of services:

As no new construction is being proposed, the current capacity to serve the affected territory has already been designed and implemented.



e. List any assessments, fees, or other charges to be levied as part of this proposal and/or that may be levied in the near future:

Any previously authorized fees, changes, assessments, or taxes of SCV Water, including any fees, charges, assessments, or taxes related to State Water Project, shall be extended to the Annexation Area, once annexed, and the Annexation Area shall be subject to the payment of such service fees, charges, assessments, or taxes as SCV Water currently imposes and may legally impose in the future.

Once the Annexation Area is annexed, any fees, charges, assessments, or taxes for SCV Water may be collected by the County of Los Angeles Tax Collector in the same manner as ad valorem property taxes or otherwise allowed by law.

f. List any Joint Powers Authorities (JPAs) or (equivalent) which may be providing services to the affected territory and/or surrounding territory:

N/A

10. EFFECTS OF THE PROPOSED ACTION:

a. What will be the effect of the proposed action on adjacent areas?

There will be no effects to adjacent areas.

b. What will be the effect of the proposed action on mutual social and economic interests?

There will be no effects on mutual social and economic interests.

c. What will be the effect of the proposed action on the local governmental structure of the County of Los Angeles?

There will be no effects on the governmental structure of the County of Los Angeles.

d. What will be the effect of the alternative action on adjacent areas, on mutual social and economic interests, and the local governmental structure of the County of Los Angeles?

There will be no effects on mutual social and economic interests of adjacent areas.



11. OPEN SPACE LAND CONVERSION:

e. What will be the effect or impact if the proposed action is denied by LAFCO?

Denial would affect current residents in that the residents will not be paying their fair share of the community's water facilities. Denial of the Annexation will also not allow voters of the Annexation Area to participate in all applicable election activities of SCV Water, consistent with Section 11 of SB 634.

In addition, if the Annexation is denied, the residents in the annexation area will pay more in the form of higher water rates.

a.	Will the proposal r	esult in the conversion of any open-space lands to other uses?
	Yes	<u>No</u>
12.	AGRICULTURAL I	LANDS:
a.	Will the proposal h	nave any effect on maintaining the physical and economic integrity of agricultural lands? <u>No</u>
b.	Is there any Prime Yes	Agricultural Land within the affected territory? <u>No</u>

Yes <u>No</u>

Is any of the land within the affected territory currently utilized for commercial agricultural purposes?

d. Was any of the land within the affected territory utilized for commercial agricultural purposes within the last ten years?

Yes <u>No</u>

C.

13. GENERAL PLAN AND ZONING:

a. Existing General Plan land use designation(s):

The applicable LA County General Plan lands use designations are R1, A2 and O-S.

b. Is the proposal consistent with the existing General Plan land use designation?

Yes No

c. Existing Zoning designation(s):

The applicable zoning designations are R1, A2 and O-S.



d.	Is the proposal consistent with the existing zoning designation? Yes No
e.	Is the proposal within a Specific Plan? Yes <u>No</u>
f.	Existing Specific Plan Designation(s): N/A
g.	Is the proposal consistent with the existing Specific Plan designation? Yes No <u>N/A</u>
h.	If annexation to a city is proposed, what is the City's General Plan designation of the affected territory? N/A
i.	If annexation to a city is proposed, are the existing land-uses consistent with the City's General Plan designation(s) Yes No N/A
j.	If annexation to a city is proposed, what is the City's Pre-Zoning designation of the affected territory? N/A
k.	If annexation to a city is proposed, is the existing zoning consistent with the City's Pre-Zoning designation(s)? Yes No N/A
I.	Is the proposal consistent with the most recent Regional Transportation Plan adopted by Southern California Association of Governments? Yes No N/A
14.	PLAN TO PROVIDE SERVICES:
a.	Describe services to be extended to the affected territory: There will be no new services extended to the affected territory. All services are currently installed.
b.	Describe the level and range of those services to be provided: N/A
c.	Describe any improvements or upgrades of structures, roads, sewer, water facilities, or other public facilities associated with this change of organization/reorganization: No improvements as part of this proposal



d. How will services be financed?N/A

15. TIMELY AVAILABLILTY OF WATER SUPPLIES:

- a. How will the proposal impact the timely availability of water supplies adequate for projected needs?

 No impact as service is currently being provided by SCV Water
- For projects involving a proposed change in land use and/or new development Please provide a recent will-serve letter, water supply analysis, or equivalent, from the water provider(s) (wholesaler, retailer, private water company, etc.) concerning the current adequacy of water supply for the project:
 N/A

16. REGIONAL HOUSING NEEDS (only for city proposals):

a. Identify how the proposal will affect a city or cities and the County of Los Angeles in achieving their respective fair shares of the regional housing needs, as determined by the Southern California Association of Governments (SCAG):

N/A

b. Date of most recent approval by the State Department of Housing and Community Development (HCD) of the City's Housing Element:

N/A

17. ENVIRONMENTAL JUSTICE:

Government Code Section 56668(p) defines environmental justice as "the fair treatment of people of all races, cultures, and incomes with respect to the location of public facilities and the provisions of public services."

a. Identify how the proposal will promote environmental justice:

Environmental Justice effects only arise if the proposed annexation will disproportionally impact a <u>disadvantaged</u> community (i.e., a community that is low-income or a community that consists of an unusually high percentage of minority families as compared to the surrounding area). There is no evidence that the proposed annexation will inflict a disproportionate impact on the surrounding community, nor is there evidence that the surrounding community is economically disadvantaged or ethnographically unusual for the area. Thus, the proposed annexation will promote the fair distribution of resources and services, and will promote environmental justice.



18. DISADVANTAGED UNINCORPORATED COMMUNITIES (DUCs):

LAFCO maintains maps of all DUC's within Los Angeles County on the "Disadvantaged Unincorporated Communities" section of LAFCO's website. Please consult these maps to determine if there are DUCs within or adjacent to the affected territory that is the subject of your proposal.

a.	ic the	affected	territory	within	a DHC3
a.	12 MIE	anecteu	territory	WILLIIII	a vuu:

NO

YES

Give general location of DUC:

b. Is the affected territory adjacent to a DUC?

NO

YES

Give general location of DUC:

19. BONDED INDEBTNESS:

a. Do the agencies whose boundaries are being changed have any existing bonded debt?

YES

NO

b. Will the proposal area be liable for payment of its fair share of this existing debt?

YES

NO

c. In the case of detachment requests, does the detaching agency propose that the subject territory continue to be liable for existing bonded debt?

YES

NO

N/A

20. CALIFORNIA ENVIRONMENTAL QUALITY ACT (CEQA) Compliance:

a. Check one:

Categorical Exemption / Statutory Exemption

CEQA Guideline Section: Sections 15074, 13520, 15319(a) and 15061(b)(3)

Negative Declaration (ND)

Mitigated Negative Declaration (MND)

Environmental Impact Report (EIR)

- Identify the Lead Agency which adopted a CEQA clearance for the proposal: Santa Clarita Valley Water Agency
- c. Date Lead Agency adopted the CEQA clearance for the proposal: December 17, 2019
- d. Submit complete copies of CEQA compliance documents. SEE ATTACHED
- e. Submit complete copies of any Notice of Exemption (NOE) or Notice of Determination (NOD).

SEE ATTACHED

Page 10 of 17



21. CITY PLAN FOR MUNICIPAL SERVICES (only for city proposals):

N/A

Municipal Se	rvice	Current Service Provider	Proposed Service Provider
Animal (Control		
Fire & Eı	mergency Medical		
Flood Co	ontrol		
Library			
Mosquit	o and Vector Control		
Park and	Recreation		
Planning	,		
Police			
Road Ma	aintenance		
Solid Wa	iste		
Street Li	ghting		
Water			
Wastewa	ater		
Animal Contr	rol		
Describe serv	ices to be extended to th	ne affected territory:	
Describe the	level and range of those	services to be provided:	
Describe any	improvements or upgrad	les or transfers of facilities:	
•			
How will serv	ices be financed?		



Fire and Emergency Services Describe services to be extended to the affected territory:
Describe the level and range of those services to be provided:
Describe any improvements or upgrades or transfers of facilities:
How will services be financed?
Flood Control Describe services to be extended to the affected territory:
Describe the level and range of those services to be provided:
Describe any improvements or upgrades or transfers of facilities:
How will services be financed?
Library Describe services to be extended to the affected territory:
Describe the level and range of those services to be provided:
Describe any improvements or upgrades or transfers of facilities:
How will services be financed?



Mosquito & Vector Control Describe services to be extended to the affected territory:
Describe the level and range of those services to be provided:
Describe any improvements or upgrades or transfers of facilities:
How will services be financed?
Parks and Recreation Describe services to be extended to the affected territory:
Describe the level and range of those services to be provided:
Describe any improvements or upgrades or transfers of facilities:
How will services be financed?
Planning Describe services to be extended to the affected territory:
Describe the level and range of those services to be provided:
Describe any improvements or upgrades or transfers of facilities:
How will services be financed?



Police Describe services to be extended to the affected territory:
Describe the level and range of those services to be provided:
Describe any improvements or upgrades or transfers of facilities:
How will services be financed?
Road Maintenance Describe services to be extended to the affected territory:
Describe the level and range of those services to be provided:
Describe any improvements or upgrades or transfers of facilities:
How will services be financed?
Solid Waste Disposal Describe services to be extended to the affected territory:
Describe the level and range of those services to be provided:
Describe any improvements or upgrades or transfers of facilities:
How will services be financed?



Street Lighting Describe services to be extended to the affected territory:
bescribe services to be exteriored to the directed territory.
Describe the level and range of those services to be provided:
Describe any improvements or upgrades or transfers of facilities:
How will services be financed?
Water
Describe services to be extended to the affected territory:
Describe the level and range of those services to be provided:
Describe any improvements or upgrades or transfers of facilities:
How will services be financed?
Wastewater
Wastewater
Wastewater
Wastewater Describe services to be extended to the affected territory:
Wastewater Describe services to be extended to the affected territory:
Wastewater Describe services to be extended to the affected territory:
Wastewater Describe services to be extended to the affected territory: Describe the level and range of those services to be provided:
Wastewater Describe services to be extended to the affected territory: Describe the level and range of those services to be provided: Describe any improvements or upgrades or transfers of facilities:
Wastewater Describe services to be extended to the affected territory: Describe the level and range of those services to be provided:



INDEMNIFICATION / LEGAL DEFENSE

As a condition to the Local Agency Formation Commission for the County of Los Angeles' (LAFCO's) evaluation of the Applicant's proposal, the Applicant and, if different, the Real Party In Interest (i.e., the landowner) hereby warrant, represent, and agree to defend, indemnify, hold harmless LAFCO and its agents, officers, commissioners, and employees from any claim, action, or proceeding against LAFCO or its agents, officers, commissioners, and employees, relating to or arising out of LAFCO's evaluation or processing of the proposal, including, but not limited to, any action to attack, set aside, void, annul, enjoin, or compel LAFCO's approval, disapproval, evaluation, or processing of the proposal, which indemnification obligation includes, but is not limited to, Applicant/Real Party In Interest being required to pay for any costs and reasonable attorneys' fees incurred or anticipated to be incurred by LAFCO in connection with any such action. This indemnification obligation shall not include intentional or willful misconduct on the part of LAFCO, but shall include passive and/or concurrent active negligence by LAFCO. Applicant/Real Party In Interest agree that LAFCO has the right to appoint its own counsel for its defense and conduct its own defense in the manner it deems in its best interest, and that such actions will not relieve or limit Applicant's/Real Party In Interest's obligations to indemnify and reimburse defense costs. At the discretion of the Executive Officer, a deposit or deposits of funds by the Applicant may be required in an amount or amounts sufficient to cover any anticipated or incurred litigation costs.

PROPOSAL CERTIFICATION

By my signature below, I hereby certify my understanding that:

- I/We are authorized to make these certifications and file this Proposal with LAFCO on behalf our city, special
 district, corporation, landowner, and/or other party filing said Proposal, and I/we will provide written evidence
 of same to LAFCO upon request.
- It is the responsibility of the Applicant to substantiate this Proposal.
- There is no guarantee, expressed or implied, that any Proposal will be approved by LAFCO.
- Each matter must be carefully evaluated by LAFCO staff.
- LAFCO staff's recommendation may change during the course of the review based on the information presented.
- A public hearing may be required, the proposal may be subject to a "protest" process, and the proposal may be subject to an election.
- The environmental review (pursuant to the California Environmental Quality Act) associated with the submittal
 of this application is preliminary, and, after further evaluation, additional information, reports, studies,
 applications, and/or fees may be required.
- The required map and geographic description must conform to the "Instructions of Completing Maps and Geographic Descriptions," to the satisfaction of the Executive Officer.
- If my proposal is denied, I am/we are not entitled to any refund of fees paid.
- Submitting inaccurate or incomplete information may result in delays or denial of my Proposal.
- The information I have provided in this Proposal, including all attachments and supplemental information provided, is accurate and correct to the best of my knowledge, subject to penalty of perjury.



- This proposal will not be scheduled for consideration by the Commission (LAFCO) until all required documents are provided, to the satisfaction of the Executive Officer.
- I/We have reviewed and agree to the Indemnification/Legal Defense terms, above.

I have read and understand the foregoing, and agree to the submittal of this Proposal.

APPLICANT

12-19-19

Signature/Date

Rick Vasilopulos

Name of Applicant

Steve Cole - Assistant General Manager
Name & Position of Person Signing
(if different from Applicant)

REAL PARTY IN INTEREST

Signature/Date

Santa Clarita Valley Water Agency Name of Real Party in Interest

Steve Cole - Assistant General Manager
Name & Position of Person Signing
(if different from Real Party In Interest)

12.19.19

[This page intentionally left blank.]